

PLANNING COMMISSION WORK SESSION AGENDA Monday, March 11, 2024 - 6:00 PM Council Chambers, 169 SW Coast Hwy, Newport, Oregon 97365

All public meetings of the City of Newport will be held in the City Council Chambers of the Newport City Hall, 169 SW Coast Highway, Newport. The meeting location is accessible to persons with disabilities. A request for an interpreter, or for other accommodations, should be made at least 48 hours in advance of the meeting to Erik Glover, City Recorder at 541.574.0613, or <u>e.glover@newportoregon.gov</u>.

All meetings are live-streamed at https://newportoregon.gov, and broadcast on Charter Channel 190. Anyone wishing to provide written public comment should send the comment to publiccomment@newportoregon.gov. Public comment must be received four hours prior to a scheduled meeting. For example, if a meeting is to be held at 3:00 P.M., the deadline to submit written comment is 11:00 A.M. If a meeting is scheduled to occur before noon, the written submitted P.M. comment must be bv 5:00 the previous dav. To provide virtual public comment during a city meeting, a request must be made to the meeting staff at least 24 hours prior to the start of the meeting. This provision applies only to public comment and presenters outside the area and/or unable to physically attend an in person meeting.

The agenda may be amended during the meeting to add or delete items, change the order of agenda items, or discuss any other business deemed necessary at the time of the meeting.

1. CALL TO ORDER

Bill Branigan, Bob Berman, Jim Hanselman, Gary East, Braulio Escobar, John Updike, Marjorie Blom, Dustin Capri, and Greg Sutton.

2. NEW BUSINESS

2.A Discuss Implementation Steps for SB 1537 "Governors Housing Bill" (Enrolled).

Memorandum Comparison of SB 1537 - Ord. 2222 Adjustments SB 1537 (Enrolled) Current Draft of Ord. 2222 Revisions Governor's Staff SB 1537 Overview DLCD HAPO Memo Newport Testimony on SB 1537 Newport Testimony on HB 3414 Ocean Shoreland Map Comprehensive Plan Map

3. UNFINISHED BUSINESS

- 3.A Finalized List of Fiscal Year 2024/25 Goal Setting. Memorandum Draft Planning Commission FY 24-25 Goals Planning Commission FY 23-24 Goals
- 3.B Planning Commission Work Program Update. PC Work Program 3-7-24

4. ADJOURNMENT

City of Newport

Memorandum

To: Planning Commission/Commission Advisory Committee

From: Derrick Tokos, Community Development Director

Date: March 7, 2024

Re: Discuss Implementation Steps for SB 1537 "Governors Housing Bill" (Enrolled)

This week, the Oregon Legislature passed SB 1537, the Governor's Housing Bill, and the legislation will become effective on June 9, 2024. It covers a number of topic areas, all of which are intended to promote the construction of housing. Attached is legislative testimony from the Governor's staff and DLCD to provide additional context. This work session will focus on those portions of the bill that the City is required to implement once the law is in effect. That consists of the housing land use adjustment and limited land use provisions (pgs. 18-26).

Our City Council has conveyed that it shares the legislatures desire to accelerate housing production, and pointed out that Newport is doing its share to help facilitate the construction of new housing units at or above 50% above projected annual need over the last 10 years and 150% over the last 5 years (see attached testimony). As you know, the city has implemented financial incentives and regulatory changes over the last 10-12 years and many of those changes have helped to accelerate housing production.

More can be done, and with draft Ordinance No. 2222 the city will make another round of regulatory changes to promote housing by removing potential regulatory barriers, a step that is called for in the city's recently adopted Housing Production Strategy. The Council has held a work session on Ordinance No. 2222, and a public hearing is scheduled for March 18, 2024.

A number of the changes contained in Ordinance No. 2222 have been tailored to either mirror or serve as an alternative to the adjustment provisions listed in SB 1537. Our City Council is very concerned about a number of the provisions in SB 1537 (testimony enclosed). Wholesale adjustments to the design standards could materially impact the character of the Nye Beach Historic District, and to a lesser extent the Bayfront, both of which are significant tourist draws. Elimination of parking minimums is also a concern, considering that Newport does not have the kind of access to alternative transportation modes (i.e. pedestrian, bicycling, transit) that urban areas have, and our roads tend to be narrower with fewer on-street parking opportunities given the steep terrain. Lastly, the loosening of height limitations can be an issue given the financial incentive property owners have to obtain view amenities of the ocean and bay.

Attached is a comparison of the SB 1537 adjustments with changes contained in draft Ordinance No. 2222. At this work session, I would like to get a sense of where the

Commission is at with regard to the SB 1537 changes. If a majority of the Commission members are comfortable with the options then implementation will be fairly straight forward. Alternatively, if the Commission is concerned about some of the SB 1537 adjustments, then the city can take steps to disincentivize their use. For example, the City could:

- a. Adopt a policy that development projects that pursue SB 1537 adjustments that will be ineligible for City financial incentives such as access to affordable housing CET funding, multiple unit property tax exemption, non-profit corporation low income housing tax exemption, or cost sharing on required infrastructure. Rationale: The City worked with the community to develop these land use standards and should not be obligated to subsidize housing projects that work around them.
- b. Projects that take advantage of SB 1537 adjustments to eliminate off-street parking minimums would not be allowed to use the narrow, shared street sections the City adopted in 2022. Rationale: SB 1537 assumes the availability of on-street parking. The City's shared street sections were developed to reduce the cost of frontage improvements in areas that are terrain constrained or lack adequate right-of-way. To accomplish this, on-street parking was sacrificed so that the road section can be as narrow as 20-ft in width.
- c. The city could potentially use fees, and process, to influence whether or not a developer views an SB 1537 adjustment or options under Ordinance No. 2222 as being more attractive. The SB 1537 adjustment requires a limited land use decision, with notice, and risk of an adverse decision. Ordinance No. 2222 allowances are ministerial, which is quicker with less risk. Using fees to incentivize or disincentivize a process is trickier, as City's are often limited to what they can charge to actual costs. Legal review may be needed on this point.

Additional areas where we might need legal assistance to inform how the City should implement the legislation include:

- a. What, if anything, can the City require of an applicant to substantiate statements that they are eligible for an SB 1537 adjustment per Section 38(2)(g)?
- b. How much flexibility do we have in structuring the SB 1537 adjustment process. On the one hand, Section 38(3) requires the City follow a limited land use decision making process, but then modifies it so that notice is only required to go to the applicant and the applicant is the only party that can file an appeal. Section 45(6) of the bill, for limited land use decisions, states that cities shall apply the procedures in this section, and only the procedures in this section, to limited land use decisions. Well, that "section" refers to notice to owners of property within 100-feet of the applicant's property. Which provision governs?
- c. Section 38(1)(b)(B) indicates that coastal shorelands are exempt from the SB 1537 adjustment allowances. Is that all land that is within the coastal shoreland boundaries (maps enclosed)? Just natural sites within the coastal shoreland areas or zones like the W-1 and W-2 that tie directly to a shoreland Comprehensive Plan designation? This could help with Nye Beach if it can be construed broadly.
- d. Does the City need to officially designate Nye Beach and Bayfront as commercial corridors to preserve ground floor areas for commercial uses.

Also, the Commission might want to consider policy considerations, such as the following:

- a. Should the City consider prohibiting residential in W-2 (currently conditional only)? The City has very few residences in water-related areas like the Bayfront. If new dwellings aren't allowed, then SB 1537's adjustment provisions would not be applicable.
- b. Is a conversation to be had with Nye Neighbors about CCRs (to protect their design standards) or possibly a change to the tourist commercial zoned areas to require at least 26% of the finished area in new dwellings be designated for non-residential use (e.g. studio, retail, etc.). This would disqualify mixed-use projects from being eligible for adjustments per Section 38(2)(e)(B), and it seems like it would be consistent with the live-work objectives of the neighborhood.

While there is a process for cities to seek approval to use their adjustment processes in lieu of the SB 1537 options, it does not appear to be viable because Newport does not offer the same range of adjustments under its existing rules in NMC Chapter 14.33.

SB 1537 cites to the state's middle housing definition (ORS 197A.420) which, for your reference, includes duplexes, triplexes, quadplexes, cottage clusters, and townhouses.

Up to this point, the City's Type II land use process has served the same function as the process for limited land use decisions. SB 1537 adds local decisions on replats, property line adjustments, and non-conforming use determinations as types of limited land use decisions and adds language at the end of the limited land use section that state "a city shall apply the procedures in this section, and only the procedures in this section, to a limited land use decisions, even if the city has not incorporated limited land use decisions into its land use regulations..." (ref: Section 45(6)). The 100 foot notice area is half the distance that we have in our code for a Type II review, so we will have to add this as a new land use process.

For this work session, I am looking for your feedback on SB 1537 adjustments, and the implementation, legal and policy options that I have outlined. Your feedback will help inform how we should proceed and should help me frame issues for our city Attorney and, potentially, outside legal counsel. The City Council will hold a work session on this topic on March 18, 2024 and detailed Planning Commission meeting minutes will be provided to them for that discussion

Attachments Comparison of SB 1537 – Ord. 2222 Adjustments SB 1537 (Enrolled) Current Draft of Ord. 2222 Revisions Governor's Staff SB 1537 Overview DLCD HAPO Memo Newport Testimony on SB 1537 & HB 3414 Ocean Shoreland Map Comprehensive Plan Map

COMPARISON OF ADJUSTMENTS IN THE GOVERNOR'S HOUSING BILL (SB 1537) AND NEWPORT ORDINANCE NO. 2222, IMPLEMENTING THE CITY'S HOUSING PRODUCTION STRATEGY

		Governor's Housing Bill (SB1537 Enrolled)	Draft Ordinance No. 2222
Sco	ppe	Net new housing units	All development types
Maximum Adjustments		10	No limit
Eligibility		Less costly, more timely housing, reduce sales/rental prices, affordable units, and accessibility. Density must be 6 units to the acre.	For housing, additional units
Decision Type		Limited land use (modified process)	Ministerial
Fee		TBD	N/A
Sunset		January 2, 2032	None
Тур	e of Adjustments		
а.	Setbacks	10% to side or rear	10% front, rear or side
b.	Landscaping	25%	10% (no landscape requirement for single family detached/attached)
C.	Parking Minimums	Total waiver	1:1 on-street credit option where parking existing on both sides of a street
d.	Minimum lot size	10% size, width, depth	10% all dimensional provisions
e.	Maximum lot size	10% size, width, depth	10% size
f.	Building coverage	10%	10%
g.	Bike parking stalls	Down to .5 spaces per unit	City standard is below threshold
h.	Bike parking location	Must allow alternate location if lockable and covered	Not regulated
h.	Building height	One-story or 20% of base zoning limit. Applies to manufactured dwelling parks, middle housing, multi-family, mixed-use. Excludes cottage clusters	Increases multi-family height limit to 40-ft (14% increase) if roof pitch is 4:12 or greater. All other buildings 10%.
i.	Unit density maximums	Not more than amount necessary to account for other allowed adjustments. Applies to the same housing types	10%
j.	Mixed-use prohibition ground floor residential	Must allow ground floor residential except one-face of the building that faces the street and is within 20-ft of the street	N/A
k.	Mixed-use prohibition of ground floor non- residential	Must allow non-residential activities on ground floor that support residential uses, like day care, live-work space, offices, exercise facilities, etc. unless alternative uses specifically designated by government in a commercial corridor.	N/A
I.	Design standards	Façade materials, color or pattern, façade articulation, roof forms and materials, entry and garage materials, garage door orientation (unless the building is adjacent to or across from a school or park), window materials (except bird-safe glazing), and window area (up to 30% provided at least 12% of the total façade is window area)	N/A
m.	Building orientation requirements	Must allow for manufactured dwelling parks, middle housing, multi-family housing, and mixed use, unless they are transit street orientation requirements	N/A
n.	Building height transition requirements	Not more than 50%. Same set of housing types	10%
0	Balconies and porches	Must allow adjustment. Same set of housing types	N/A
p.	Recesses and off-sets	Must allow adjustment. Same set of housing types	10%

82nd OREGON LEGISLATIVE ASSEMBLY--2024 Regular Session

Enrolled Senate Bill 1537

Printed pursuant to Senate Interim Rule 213.28 by order of the President of the Senate in conformance with presession filing rules, indicating neither advocacy nor opposition on the part of the President (at the request of Governor Tina Kotek for Office of the Governor)

CHAPTER

AN ACT

Relating to housing; creating new provisions; amending ORS 183.471, 197.015, 197.195, 197.335, 197.843, 215.427, 227.178 and 455.770; and prescribing an effective date.

Be It Enacted by the People of the State of Oregon:

HOUSING ACCOUNTABILITY AND PRODUCTION OFFICE

<u>SECTION 1.</u> <u>Housing Accountability and Production Office.</u> (1) The Department of Land Conservation and Development and the Department of Consumer and Business Services shall enter into an interagency agreement to establish and administer the Housing Accountability and Production Office.

(2) The Housing Accountability and Production Office shall:

(a) Provide technical assistance, including assistance through grants, to local governments to:

(A) Comply with housing laws;

(B) Reduce permitting and land use barriers to housing production; and

(C) Support reliable and effective implementation of local procedures and standards relating to the approval of residential development projects.

(b) Serve as a resource, which includes providing responses to requests for technical assistance with complying with housing laws, to:

(A) Local governments, as defined in ORS 174.116; and

(B) Applicants for land use and building permits for residential development who are experiencing permitting and land use barriers related to housing production.

(c) Investigate and respond to complaints of violations of housing laws under section 2 of this 2024 Act.

(d) Establish best practices related to model codes, typical drawings and specifications as described in ORS 455.062, procedures and practices by which local governments may comply with housing laws.

(e) Provide optional mediation of active disputes relating to housing laws between a local government and applicants for land use and building permits for residential development, including mediation under ORS 197.860.

(f) Coordinate agencies that are involved in the housing development process, including, but not limited to, the Department of Land Conservation and Development, Department of

Consumer and Business Services, Housing and Community Services Department and Oregon Business Development Department, to enable the agencies to support local governments and applicants for land use and building permits for residential development by identifying state agency technical and financial resources that can address identified housing development and feasibility barriers.

(g) Establish policy and funding priorities for state agency resources and programs for the purpose of addressing barriers to housing production, including, but not limited to, making recommendations for moneys needed for the purposes of section 35 of this 2024 Act.

(3) The Land Conservation and Development Commission and the Department of Consumer and Business Services shall coordinate in adopting, amending or repealing rules for:

(a) Carrying out the respective responsibilities of the departments and the office under sections 1 to 5 of this 2024 Act.

(b) Model codes, development plans, procedures and practices by which local governments may comply with housing laws.

(c) Establishing standards by which complaints are investigated and pursued.

(4) The office shall prioritize assisting local governments in voluntarily undertaking changes to come into compliance with housing laws.

(5) As used in sections 1 to 5 of this 2024 Act:

(a) "Housing law" means ORS chapter 197A and ORS 92.010 to 92.192, 92.830 to 92.845, 197.360 to 197.380, 197.475 to 197.493, 197.505 to 197.540, 197.660 to 197.670, 197.748, 215.402 to 215.438, 227.160 to 227.186, 455.148, 455.150, 455.152, 455.153, 455.156, 455.157, 455.165, 455.170, 455.175, 455.180, 455.185 to 455.198, 455.200, 455.202 to 455.208, 455.210, 455.220, 455.465 and 455.467 and administrative rules implementing those laws, to the extent that the law or rule imposes a mandatory duty on a local government or its officers, employees or agents and the application of the law or rule applies to residential development or pertains to a permit for a residential use or a division of land for residential purposes.

(b) "Residential" includes mixed-use residential development.

SECTION 2. Office responses to violations of housing laws. (1) The Housing Accountability and Production Office shall establish a form or format through which the office receives allegations of local governments' violations of housing laws that impact housing production. For complaints that relate to a specific development project, the office may receive complaints only from the project applicant. For complaints not related to a specific development project, the office may receive complaints from any person within the local government's jurisdiction or the Department of Land Conservation and Development or the Department of Consumer and Business Services.

(2)(a) Except as provided in paragraph (c) of this subsection, the office shall investigate suspected violations of housing laws or violations credibly alleged under subsection (1) of this section.

(b) The office shall develop consistent procedures to evaluate and determine the credibility of alleged violations of housing laws.

(c) If a complainant has filed a notice of appeal with the Land Use Board of Appeals or has initiated private litigation regarding any aspect of the application decision that was alleged to have been the subject of the housing law violation, the office may not further participate in the specific complaint or its appeal, except for:

(A) Providing agency briefs, including briefs under ORS 197.830 (8), to the board or the court;

(B) Providing technical assistance to the local government unrelated to the resolution of the specific complaint; or

(C) Mediation at the request of the local government and complainant, including mediation under ORS 197.860.

(3)(a) If the office has a reasonable basis to conclude that a violation was or is being committed, the office shall deliver written warning notice to the local government specifying

the violation and any authority under this section that the office intends to invoke if the violation continues or is not remedied. The notice must include an invitation to address or remedy the suspected violation through mediation, the execution of a compliance agreement to voluntarily remedy the situation, the adoption of suitable model codes developed by the office under section 1 (3)(b) of this 2024 Act or other remedies suitable to the specific violation.

(b) The office shall prioritize technical assistance funding to local governments that agree to comply with housing laws under this subsection.

(c) A determination by the office is not a legislative, judicial or quasi-judicial decision.

(4) No earlier than 60 days after a warning notice is delivered under subsection (3) of this section, the office may:

(a) Initiate a request for an enforcement order of the Land Conservation and Development Commission by delivering a notice of request under section 3 (3) of this 2024 Act.

(b) Seek a court order against a local government as described under ORS 455.160 (3) without being adversely affected or serving the demand as described in ORS 455.160 (2).

(c) Notwithstanding ORS 197.090 (2)(b) to (e), participate in and seek review of a matter under ORS 197.090 (2)(a) that pertains to housing laws without the notice or consent of the commission. No less than once every two years, the office shall report to the commission on the matters in which the office participated under this paragraph.

(d) Except regarding matters under the exclusive jurisdiction of the Land Use Board of Appeals, apply to a circuit court for an order compelling compliance with any housing law. If the court finds that the defendant is not complying with a housing law, the court may grant an injunction requiring compliance.

(5) The office may not, in the name of the office, exercise the authority of the Department of Land Conservation and Development under ORS 197A.130.

(6) The office shall send notice to each complainant under subsection (1) of this section at the time that the office:

(a) Takes any action under subsection (3) or (4) of this section; or

(b) Has determined that it will not take further actions or make further investigations.

(7) The actions authorized of the office under this section are in addition to and may be exercised in conjunction with any other investigative or enforcement authority that may be exercised by the Department of Land Conservation and Development, the Land Conservation and Development Commission or the Department of Consumer and Business Services.

(8) Nothing in this section:

(a) Amends the jurisdiction of the Land Use Board of Appeals or of a circuit court;

- (b) Creates a new cause of action; or
- (c) Tolls or extends:
- (A) The statute of limitations for any claim; or
- (B) The deadline for any appeal or other action.

SECTION 3. Office enforcement orders. (1) The Housing Accountability and Production Office may request an enforcement order under section 2 (4)(a) of this 2024 Act requiring that a local government take action necessary to bring its comprehensive plan, land use regulation, limited land use decisions or other land use decisions or actions into compliance with a housing law, except for a housing law that pertains to the state building code or the administration of the code.

(2) Except as otherwise provided in this section, a request for an enforcement order by the office is subject to the applicable provisions of ORS 197.335 and ORS chapter 183 and is not subject to ORS 197.319, 197.324 or 197.328.

(3) The office shall make a request for an enforcement order under this section by delivering a notice to the local government that states the grounds for initiation and summarizes the procedures for the enforcement order proceeding along with a copy of the notice

to the Land Conservation and Development Commission. A decision of the office to initiate an enforcement order is not subject to appeal.

(4) After receiving notice of an enforcement order request under subsection (3) of this section, the local government shall deliver a notice to an affected applicant, if any, in substantially the following form:

NOTICE: The Housing Accountability and Production Office has found good cause for an enforcement proceeding against _________ (name of local government). An enforcement order may be adopted that could limit, prohibit or require the application of specified criteria to any action authorized by this decision but not applied for until after the adoption of the enforcement order. Future applications for building permits or time extensions may be affected.

(5) Within 14 days after receipt by the commission of the notice under subsection (3) of this section, the Director of the Department of Land Conservation and Development shall assign the enforcement order proceedings to a hearings officer who is:

(a) An administrative law judge assigned under ORS 183.635; or

(b) A hearings officer randomly selected from a pool of officers appointed by the commission to review proceedings initiated under this section.

(6) The hearings officer shall schedule a contested case hearing within 60 days of the delivery of the notice to the commission under subsection (3) of this section.

(7)(a) The hearings officer shall prepare a proposed enforcement order or order of dismissal, including recommended findings and conclusions of law.

(b) A proposed enforcement order may require the local government to take any necessary action to comply with housing laws that is suitable to address the basis for the proposed enforcement order, including requiring the adoption or application of suitable models that have been developed by the office under section 1 (3)(b) of this 2024 Act.

(c) The hearings officer must issue and serve the proposed enforcement order on the office and all parties to the hearing within 30 days of the date the record closed.

(8)(a) The proposed enforcement order becomes a final order of the commission 14 days after service on the office and all parties to the hearing, unless the office or a party to the hearing appeals the proposed enforcement order to the commission prior to the proposed enforcement order becoming final.

(b) If the proposed enforcement order is appealed, the commission shall consider the matter at:

(A) Its next regularly scheduled meeting; or

(B) If the appeal is made 45 or fewer days prior to the next regularly scheduled meeting, at the following regularly scheduled meeting or a special meeting held earlier.

(9) The commission shall affirm, affirm with modifications or reverse the proposed enforcement order. The commission shall issue a final order no later than 30 days after the meeting at which it considered the matter.

(10) The commission may adopt rules administering this section, including rules related to standing, preserving issues for commission review or other provisions concerning the commission's scope and standard for review of proposed enforcement orders under this section.

<u>SECTION 4.</u> Housing Accountability and Production Office Fund. (1) The Housing Accountability and Production Office Fund is established in the State Treasury, separate and distinct from the General Fund.

(2) The Housing Accountability and Production Office Fund consists of moneys appropriated, allocated, deposited or transferred to the fund by the Legislative Assembly or otherwise.

(3) Interest earned by the fund shall be credited to the fund.

(4) Moneys in the fund are continuously appropriated to the Department of Land Conservation and Development to administer the fund, to operate the Housing Accountability and Production Office and to implement sections 1 to 5 of this 2024 Act.

<u>SECTION 5.</u> <u>Reporting.</u> On or before September 15, 2026, the Housing Accountability and Production Office shall:

(1) Contract with one or more organizations possessing relevant expertise to produce a report identifying improvements in the local building plan review approval, design review approval, land use, zoning and permitting processes, including but not limited to plan review approval timelines, process efficiency, local best practices and other ways to accelerate and improve the efficiency of the development process for construction, with a focus on increasing housing production.

(2) Produce a report based on a study by the office of state and local timelines and standards related to public works and building permit application review and develop recommendations for changes to reduce complexity, delay or costs that inhibit housing production, including an evaluation of their effect on the feasibility of varying housing types and affordability levels.

(3) Produce a report summarizing state agency plans, policies and programs related to reducing or eliminating regulatory barriers to the production of housing. The report must also include recommendations on how state agencies may prioritize resources and programs to increase housing production.

(4) Provide the reports under subsections (1) to (3) of this section to one or more appropriate interim committees of the Legislative Assembly in the manner provided in ORS 192.245.

SECTION 6. Sunset. Section 5 of this 2024 Act is repealed on January 2, 2027.

SECTION 7. Operative and applicable dates. (1) Sections 2 and 3 of this 2024 Act become operative on July 1, 2025.

(2) Sections 2 and 3 of this 2024 Act apply only to violations of housing laws occurring on or after July 1, 2025.

(3) The Department of Land Conservation and Development and Department of Consumer and Business Services may take any action before the operative date specified in subsection (1) of this section that is necessary for the departments or the Housing Accountability and Production Office to exercise, on and after the operative date, all of the duties, functions and powers conferred by sections 1 to 5, 35, 39 and 46 of this 2024 Act.

OPTING IN TO AMENDED HOUSING REGULATIONS

SECTION 8. ORS 215.427 is amended to read:

215.427. (1) Except as provided in subsections (3), (5) and (10) of this section, for land within an urban growth boundary and applications for mineral aggregate extraction, the governing body of a county or its designee shall take final action on an application for a permit, limited land use decision or zone change, including resolution of all appeals under ORS 215.422, within 120 days after the application is deemed complete. The governing body of a county or its designee shall take final action on all other applications for a permit, limited land use decision or zone change, including resolution of all appeals under ORS 215.422, within 120 days after the application of all appeals under ORS 215.422, within 150 days after the application is deemed complete, except as provided in subsections (3), (5) and (10) of this section.

(2) If an application for a permit, limited land use decision or zone change is incomplete, the governing body or its designee shall notify the applicant in writing of exactly what information is missing within 30 days of receipt of the application and allow the applicant to submit the missing

Enrolled Senate Bill 1537 (SB 1537-B)

information. The application shall be deemed complete for the purpose of subsection (1) of this section and ORS 197A.470 upon receipt by the governing body or its designee of:

(a) All of the missing information;

(b) Some of the missing information and written notice from the applicant that no other information will be provided; or

(c) Written notice from the applicant that none of the missing information will be provided.

(3)(a) If the application was complete when first submitted or the applicant submits additional information[, as described in subsection (2) of this section,] within 180 days of the date the application was first submitted [and the county has a comprehensive plan and land use regulations acknowledged under ORS 197.251], approval or denial of the application [shall be based] **must be based**:

(A) Upon the standards and criteria that were applicable at the time the application was first submitted[.]; or

(B) For an application relating to development of housing, upon the request of the applicant, those standards and criteria that are operative at the time of the request.

(b) If an applicant requests review under different standards as provided in paragraph (a)(B) of this subsection:

(A) For the purposes of this section, any applicable timelines for completeness review and final decisions restart as if a new application were submitted on the date of the request;

(B) For the purposes of this section and ORS 197A.470 the application is not deemed complete until:

(i) The county determines that additional information is not required under subsection (2) of this section; or

(ii) The applicant makes a submission under subsection (2) of this section in response to a county's request;

(C) A county may deny a request under paragraph (a)(B) of this subsection if:

(i) The county has issued a public notice of the application; or

(ii) A request under paragraph (a)(B) of this subsection was previously made; and

(D) The county may not require that the applicant:

(i) Pay a fee, except to cover additional costs incurred by the county to accommodate the request;

(ii) Submit a new application or duplicative information, unless information resubmittal is required because the request affects or changes information in other locations in the application or additional narrative is required to understand the request in context; or

(iii) Repeat redundant processes or hearings that are inapplicable to the change in standards or criteria.

[(b) If the application is for industrial or traded sector development of a site identified under section 12, chapter 800, Oregon Laws 2003, and proposes an amendment to the comprehensive plan, approval or denial of the application must be based upon the standards and criteria that were applicable at the time the application was first submitted, provided the application complies with paragraph (a) of this subsection.]

(4) On the 181st day after first being submitted, the application is void if the applicant has been notified of the missing information as required under subsection (2) of this section and has not submitted:

(a) All of the missing information;

(b) Some of the missing information and written notice that no other information will be provided; or

(c) Written notice that none of the missing information will be provided.

(5) The period set in subsection (1) of this section or the 100-day period set in ORS 197A.470 may be extended for a specified period of time at the written request of the applicant. The total of all extensions, except as provided in subsection (10) of this section for mediation, may not exceed 215 days.

(6) The period set in subsection (1) of this section applies:

Enrolled Senate Bill 1537 (SB 1537-B)

(a) Only to decisions wholly within the authority and control of the governing body of the county; and

(b) Unless the parties have agreed to mediation as described in subsection (10) of this section or ORS 197.319 (2)(b).

(7) Notwithstanding subsection (6) of this section, the period set in subsection (1) of this section and the 100-day period set in ORS 197A.470 do not apply to:

(a) A decision of the county making a change to an acknowledged comprehensive plan or a land use regulation that is submitted to the Director of the Department of Land Conservation and Development under ORS 197.610; or

(b) A decision of a county involving an application for the development of residential structures within an urban growth boundary, where the county has tentatively approved the application and extends these periods by no more than seven days in order to assure the sufficiency of its final order.

(8) Except when an applicant requests an extension under subsection (5) of this section, if the governing body of the county or its designee does not take final action on an application for a permit, limited land use decision or zone change within 120 days or 150 days, as applicable, after the application is deemed complete, the county shall refund to the applicant either the unexpended portion of any application fees or deposits previously paid or 50 percent of the total amount of such fees or deposits, whichever is greater. The applicant is not liable for additional governmental fees incurred subsequent to the payment of such fees or deposits. However, the applicant is responsible for the costs of providing sufficient additional information to address relevant issues identified in the consideration of the application.

(9) A county may not compel an applicant to waive the period set in subsection (1) of this section or to waive the provisions of subsection (8) of this section or ORS 197A.470 or 215.429 as a condition for taking any action on an application for a permit, limited land use decision or zone change except when such applications are filed concurrently and considered jointly with a plan amendment.

(10) The periods set forth in subsections (1) and (5) of this section and ORS 197A.470 may be extended by up to 90 additional days, if the applicant and the county agree that a dispute concerning the application will be mediated.

SECTION 9. ORS 227.178 is amended to read:

227.178. (1) Except as provided in subsections (3), (5) and (11) of this section, the governing body of a city or its designee shall take final action on an application for a permit, limited land use decision or zone change, including resolution of all appeals under ORS 227.180, within 120 days after the application is deemed complete.

(2) If an application for a permit, limited land use decision or zone change is incomplete, the governing body or its designee shall notify the applicant in writing of exactly what information is missing within 30 days of receipt of the application and allow the applicant to submit the missing information. The application shall be deemed complete for the purpose of subsection (1) of this section or ORS 197A.470 upon receipt by the governing body or its designee of:

(a) All of the missing information;

(b) Some of the missing information and written notice from the applicant that no other information will be provided; or

(c) Written notice from the applicant that none of the missing information will be provided.

(3)(a) If the application was complete when first submitted or the applicant submits the requested additional information within 180 days of the date the application was first submitted [and the city has a comprehensive plan and land use regulations acknowledged under ORS 197.251], approval or denial of the application [shall] **must** be based:

(A) Upon the standards and criteria that were applicable at the time the application was first submitted[.]; or

(B) For an application relating to development of housing, upon the request of the applicant, those standards and criteria that are operative at the time of the request.

Enrolled Senate Bill 1537 (SB 1537-B)

(b) If an applicant requests review under different standards as provided in paragraph (a)(B) of this subsection:

(A) For the purposes of this section, any applicable timelines for completeness review and final decisions restart as if a new application were submitted on the date of the request;

(B) For the purposes of this section and ORS 197A.470 the application is not deemed complete until:

(i) The city determines that additional information is not required under subsection (2) of this section; or

(ii) The applicant makes a submission under subsection (2) of this section in response to a city's request;

(C) A city may deny a request under paragraph (a)(B) of this subsection if:

(i) The city has issued a public notice of the application; or

(ii) A request under paragraph (a)(B) of this subsection was previously made; and

(D) The city may not require that the applicant:

(i) Pay a fee, except to cover additional costs incurred by the city to accommodate the request;

(ii) Submit a new application or duplicative information, unless information resubmittal is required because the request affects or changes information in other locations in the application or additional narrative is required to understand the request in context; or

(iii) Repeat redundant processes or hearings that are inapplicable to the change in standards or criteria.

[(b) If the application is for industrial or traded sector development of a site identified under section 12, chapter 800, Oregon Laws 2003, and proposes an amendment to the comprehensive plan, approval or denial of the application must be based upon the standards and criteria that were applicable at the time the application was first submitted, provided the application complies with paragraph (a) of this subsection.]

(4) On the 181st day after first being submitted, the application is void if the applicant has been notified of the missing information as required under subsection (2) of this section and has not submitted:

(a) All of the missing information;

(b) Some of the missing information and written notice that no other information will be provided; or

(c) Written notice that none of the missing information will be provided.

(5) The 120-day period set in subsection (1) of this section or the 100-day period set in ORS 197A.470 may be extended for a specified period of time at the written request of the applicant. The total of all extensions, except as provided in subsection (11) of this section for mediation, may not exceed 245 days.

(6) The 120-day period set in subsection (1) of this section applies:

(a) Only to decisions wholly within the authority and control of the governing body of the city; and

(b) Unless the parties have agreed to mediation as described in subsection (11) of this section or ORS 197.319 (2)(b).

(7) Notwithstanding subsection (6) of this section, the 120-day period set in subsection (1) of this section and the 100-day period set in ORS 197A.470 do not apply to:

(a) A decision of the city making a change to an acknowledged comprehensive plan or a land use regulation that is submitted to the Director of the Department of Land Conservation and Development under ORS 197.610; or

(b) A decision of a city involving an application for the development of residential structures within an urban growth boundary, where the city has tentatively approved the application and extends these periods by no more than seven days in order to assure the sufficiency of its final order.

(8) Except when an applicant requests an extension under subsection (5) of this section, if the governing body of the city or its designee does not take final action on an application for a permit,

Enrolled Senate Bill 1537 (SB 1537-B)

limited land use decision or zone change within 120 days after the application is deemed complete, the city shall refund to the applicant, subject to the provisions of subsection (9) of this section, either the unexpended portion of any application fees or deposits previously paid or 50 percent of the total amount of such fees or deposits, whichever is greater. The applicant is not liable for additional governmental fees incurred subsequent to the payment of such fees or deposits. However, the applicant is responsible for the costs of providing sufficient additional information to address relevant issues identified in the consideration of the application.

(9)(a) To obtain a refund under subsection (8) of this section, the applicant may either:

(A) Submit a written request for payment, either by mail or in person, to the city or its designee; or

(B) Include the amount claimed in a mandamus petition filed under ORS 227.179. The court shall award an amount owed under this section in its final order on the petition.

(b) Within seven calendar days of receiving a request for a refund, the city or its designee shall determine the amount of any refund owed. Payment, or notice that no payment is due, shall be made to the applicant within 30 calendar days of receiving the request. Any amount due and not paid within 30 calendar days of receipt of the request shall be subject to interest charges at the rate of one percent per month, or a portion thereof.

(c) If payment due under paragraph (b) of this subsection is not paid within 120 days after the city or its designee receives the refund request, the applicant may file an action for recovery of the unpaid refund. In an action brought by a person under this paragraph, the court shall award to a prevailing applicant, in addition to the relief provided in this section, reasonable attorney fees and costs at trial and on appeal. If the city or its designee prevails, the court shall award reasonable attorney fees and costs at trial and on appeal if the court finds the petition to be frivolous.

(10) A city may not compel an applicant to waive the 120-day period set in subsection (1) of this section or to waive the provisions of subsection (8) of this section or ORS 197A.470 or 227.179 as a condition for taking any action on an application for a permit, limited land use decision or zone change except when such applications are filed concurrently and considered jointly with a plan amendment.

(11) The periods set forth in subsections (1) and (5) of this section and ORS 197A.470 may be extended by up to 90 additional days, if the applicant and the city agree that a dispute concerning the application will be mediated.

ATTORNEY FEES FOR NEEDED HOUSING CHALLENGES

SECTION 10. ORS 197.843 is amended to read:

197.843. (1) The Land Use Board of Appeals shall award attorney fees to:

(a) An applicant whose application is only for the development of affordable housing[, as defined in ORS 197A.445, or publicly supported housing, as defined in ORS 456.250], if the board [affirms a quasi-judicial land use decision approving the application or] reverses a quasi-judicial land use decision denying the application[.];

(b) An applicant whose application is only for the development of housing and was approved by the local government, if the board affirms the decision; and

(c) The local government that approved a quasi-judicial land use decision described in paragraph (b) of this subsection.

(2) For housing other than affordable housing, the attorney fees specified in subsection (1)(b) and (c) of this section apply only within urban growth boundaries.

[(2)] (3) A party who was awarded attorney fees under this section or ORS 197.850 shall repay the fees plus any interest from the time of the judgment if the property upon which the fees are based is developed for a use other than [affordable] **the proposed** housing.

- [(3)] (4) As used in this section:
- [(a) "Applicant" includes:]

Enrolled Senate Bill 1537 (SB 1537-B)

[(A) An applicant with a funding reservation agreement with a public funder for the purpose of developing publicly supported housing;]

[(B) A housing authority, as defined in ORS 456.005;]

[(C) A qualified housing sponsor, as defined in ORS 456.548;]

[(D) A religious nonprofit corporation;]

[(E) A public benefit nonprofit corporation whose primary purpose is the development of affordable housing; and]

 $[(F) A \ local \ government \ that \ approved \ the \ application \ of \ an \ applicant \ described \ in \ this \ paragraph.]$

(a) "Affordable housing" means affordable housing, as defined in ORS 197A.445, or publicly supported housing, as defined in ORS 456.250.

(b) "Attorney fees" includes prelitigation legal expenses, including preparing **and processing** the application and supporting the application in local land use hearings or proceedings.

SECTION 11. Operative and applicable dates. (1) The amendments to ORS 197.843 by section 10 of this 2024 Act become operative on January 1, 2025.

(2) The amendments to ORS 197.843 by section 10 of this 2024 Act apply to decisions for which a notice of intent to appeal under ORS 197.830 is filed on or after January 1, 2025.

INFRASTRUCTURE SUPPORTING HOUSING PRODUCTION

SECTION 12. Sections 13 and 14 of this 2024 Act are added to and made a part of ORS chapter 285A.

SECTION 13. Capacity and support for infrastructure planning. The Oregon Business Development Department shall provide capacity and support for infrastructure planning to municipalities to enable them to plan and finance infrastructure for water, sewers and sanitation, stormwater and transportation consistent with opportunities to produce housing units at densities defined in section 55 (3)(a)(C) of this 2024 Act. "Capacity and support" includes assistance with local financing opportunities, state and federal grant navigation, writing, review and administration, resource sharing, regional collaboration support and technical support, including engineering and design assistance and other capacity or support as the department may designate by rule.

<u>SECTION 14.</u> <u>Housing Infrastructure Support Fund.</u> (1) The Housing Infrastructure Support Fund is established in the State Treasury, separate and distinct from the General Fund.

(2) The Housing Infrastructure Support Fund consists of moneys appropriated, allocated, deposited or transferred to the fund by the Legislative Assembly or otherwise.

(3) Interest earned by the fund shall be credited to the fund.

(4) Moneys in the fund are continuously appropriated to the Oregon Business Development Department to administer the fund and to implement section 13 of this 2024 Act.

SECTION 15. Sunset. (1) Sections 13 and 14 of this 2024 Act are repealed on January 2, 2030.

(2) Any unobligated moneys in the Housing Infrastructure Support Fund on January 2, 2030, must be transferred to the General Fund for general governmental purposes.

SECTION 16. Infrastructure recommendation and reporting. (1) On or before December 31, 2024, the Department of Land Conservation and Development, in consultation with the Housing and Community Services Department, the Oregon Business Development Department and other agencies that fund and support local infrastructure projects, shall submit a report to an appropriate interim committee of the Legislative Assembly in the manner provided in ORS 192.245 that includes a list of key considerations and metrics the Legislative Assembly could use to evaluate, screen and prioritize proposed local infrastructure projects that facilitate and support housing within an urban growth boundary.

Enrolled Senate Bill 1537 (SB 1537-B)

(2) The Department of Land Conservation and Development shall facilitate an engagement process with local governments, tribal nations, the development community, housing advocates, conservation groups, property owners, community partners and other interested parties to inform the list of key considerations and metrics.

NOTE: Sections 17 through 23 were deleted by amendment. Subsequent sections were not renumbered.

HOUSING PROJECT REVOLVING LOANS

SECTION 24. As used in sections 24 to 35 of this 2024 Act:

(1) "Assessor," "tax collector" and "treasurer" mean the individual filling that county office so named or any county officer performing the functions of the office under another name.

(2) "County tax officers" and "tax officers" mean the assessor, tax collector and treasurer of a county.

(3) "Eligible costs" means the following costs associated with an eligible housing project:

(a) Infrastructure costs, including, but not limited to, system development charges;

(b) Predevelopment costs;

(c) Construction costs; and

(d) Land write-downs.

(4) "Eligible housing project" means a project to construct housing, or to convert a building from a nonresidential use to housing, that is:

(a) Affordable to households with low income or moderate income as those terms are defined in ORS 458.610;

(b) If for-sale property, a single-family dwelling, middle housing as defined in ORS 197A.420 or a multifamily dwelling that is affordable as described in paragraph (a) of this subsection continuously from initial sale for a period, to be established by the Housing and Community Services Department and the sponsoring jurisdiction, of not less than the term of the loan related to the for-sale property; or

(c) If rental property:

(A)(i) Middle housing as defined in ORS 197A.420;

(ii) A multifamily dwelling;

(iii) An accessory dwelling unit as defined in ORS 215.501; or

(iv) Any other form of affordable housing or moderate income housing; and

(B) Rented at a monthly rate that is affordable to households with an annual income not greater than 120 percent of the area median income, such affordability to be maintained for a period, to be established by the department and the sponsoring jurisdiction, of not less than the term of the loan related to the rental property.

(5) "Eligible housing project property" means the taxable real and personal property constituting the improvements of an eligible housing project.

(6) "Fee payer" means, for any property tax year, the person responsible for paying ad valorem property taxes on eligible housing project property to which a grant awarded under section 29 of this 2024 Act relates.

(7) "Fire district taxes" means property taxes levied by fire districts within whose territory all or a portion of eligible housing project property is located.

(8) "Nonexempt property" means property other than eligible housing project property in the tax account that includes eligible housing project property.

(9) "Nonexempt taxes" means the ad valorem property taxes assessed on nonexempt property.

(10) "Sponsoring jurisdiction" means:

(a)(A) A city with respect to eligible housing projects located within the city boundaries; or

(B) A county with respect to eligible housing projects located in urban unincorporated areas of the county; or

(b) The governing body of a city or county described in paragraph (a) of this subsection. <u>SECTION 25.</u> (1)(a) A sponsoring jurisdiction may adopt by ordinance or resolution a program under which the sponsoring jurisdiction awards grants to developers for eligible

costs.(b) Before adopting the program, the sponsoring jurisdiction shall consult with the governing body of any city or county with territory inside the boundaries of the sponsoring jurisdiction.

(2) The ordinance or resolution shall set forth:

(a) The kinds of eligible housing projects for which a developer may seek a grant under the program; and

(b) Any eligibility requirements to be imposed on projects and developers in addition to those required under sections 24 to 35 of this 2024 Act.

(3) A grant award:

(a) Shall be in the amount determined under section 26 (3) of this 2024 Act; and

(b) May include reimbursement for eligible costs incurred for up to 12 months preceding the date on which the eligible housing project received local site approval.

(4) Eligible housing project property for which a developer receives a grant for eligible costs may not be granted any exemption, partial exemption or special assessment of ad valorem property taxes other than the exemption granted under section 30 of this 2024 Act.

(5) A sponsoring jurisdiction may amend an ordinance or resolution adopted pursuant to this section at any time. The amendments shall apply only to applications submitted under section 26 of this 2024 Act on or after the effective date of the ordinance or resolution.

<u>SECTION 26.</u> (1)(a) A sponsoring jurisdiction that adopts a grant program pursuant to section 25 of this 2024 Act shall prescribe an application process, including forms and deadlines, by which a developer may apply for a grant with respect to an eligible housing project.

(b) An application for a grant must include, at a minimum:

(A) A description of the eligible housing project;

(B) A detailed explanation of the affordability of the eligible housing project;

(C) An itemized description of the eligible costs for which the grant is sought;

(D) The proposed schedule for completion of the eligible housing project;

(E) A project pro forma demonstrating that the project would not be economically feasible but for receipt of the grant moneys; and

(F) Any other information, documentation or attestation that the sponsoring jurisdiction considers necessary or convenient for the application review process.

(c)(A) The project pro forma under paragraph (b)(E) of this subsection shall be on a form provided to the sponsoring jurisdiction by the Housing and Community Services Department and made available to grant applicants.

(B) The department may enter into an agreement with a third party to develop the project pro forma template.

(2)(a) The review of an application under this section shall be completed within 90 days following the receipt of the application by the sponsoring jurisdiction.

(b) Notwithstanding paragraph (a) of this subsection:

(A) The sponsoring jurisdiction may in its sole discretion extend the review process beyond 90 days if the volume of applications would make timely completion of the review process unlikely.

(B) The sponsoring jurisdiction may consult with a developer about the developer's application, and the developer, after the consultation, may amend the application on or before a deadline set by the sponsoring jurisdiction.

(3) The sponsoring jurisdiction shall:

(a) Review each application;

Enrolled Senate Bill 1537 (SB 1537-B)

(b) Request that the county tax officers provide to the sponsoring jurisdiction the amounts determined under section 27 of this 2024 Act;

(c) Set the term of the loan that will fund the grant award for a period not to exceed the greater of:

(A) Ten years following July 1 of the first property tax year for which the completed eligible housing project property is estimated to be taken into account; or

(B) If agreed upon by the sponsoring jurisdiction and the department, the period required for the loan principal and fees to be repaid in full;

(d) Set the amount of the grant that may be awarded to the developer under section 29 (2) of this 2024 Act by multiplying the increment determined under section 27 (1)(c) of this 2024 Act by the term of the loan; and

(e)(A) Provisionally approve the application as submitted;

(B) Provisionally approve the application on terms other than those requested in the application; or

(C) Reject the application.

(4)(a) The sponsoring jurisdiction shall forward provisionally approved applications to the Housing and Community Services Department.

(b) The department shall review the provisionally approved applications for completeness, including, but not limited to, the completeness of the project pro forma submitted with the application under subsection (1)(b)(E) of this section and the amounts computed under section 27 (1) of this 2024 Act and notify the sponsoring jurisdiction of its determination.

(5)(a) If the department has determined that a provisionally approved application is incomplete, the sponsoring jurisdiction may:

(A) Consult with the applicant developer and reconsider the provisionally approved application after the applicant revises it; or

(B) Reject the provisionally approved application.

(b) If the department has determined that a provisionally approved application is complete, the approval shall be final.

(c) The sponsoring jurisdiction shall notify each applicant and the department of the final approval or rejection of an application and the amount of the grant award.

(d) The rejection of an application and the amount of a grant award may not be appealed, but a developer may reapply for a grant at any time within the applicable deadlines of the grant program for the same or another eligible housing project.

(6) Upon request by a sponsoring jurisdiction, the department may assist the sponsoring jurisdiction with, or perform on behalf of the sponsoring jurisdiction, any duty required under this section.

<u>SECTION 27.</u> (1) Upon request of the sponsoring jurisdiction under section 26 (3)(b) of this 2024 Act, the assessor of the county in which is located the eligible housing project to which an application being reviewed under section 26 of this 2024 Act relates shall:

(a) Using the last certified assessment roll for the property tax year in which the application is received under section 26 of this 2024 Act:

(A) Determine the amount of property taxes assessed against all tax accounts that include the eligible housing project property; and

(B) Subtract the amount of operating taxes as defined in ORS 310.055 and local option taxes as defined in ORS 310.202 levied by fire districts from the amount determined under subparagraph (A) of this paragraph.

(b) For the first property tax year for which the completed eligible housing project property is estimated to be taken into account:

(A) Determine the estimated amount of property taxes that will be assessed against all tax accounts that include the eligible housing project property; and

(B) Subtract the estimated amount of operating taxes and local option taxes levied by fire districts from the amount determined under subparagraph (A) of this paragraph.

Enrolled Senate Bill 1537 (SB 1537-B)

(c) Determine the amount of the increment that results from subtracting the amount determined under subsection (1)(a) of this section from the amount determined under subsection (1)(b) of this section.

(2) As soon as practicable after determining amounts under this section, the county tax officers shall provide written notice to the sponsoring jurisdiction of the amounts.

<u>SECTION 28.</u> (1)(a) The Housing and Community Services Department shall develop a program to make loans to sponsoring jurisdictions to fund grants awarded under the sponsoring jurisdiction's grant program adopted pursuant to section 25 of this 2024 Act.

(b) The loans shall be interest free for the term set by the sponsoring jurisdiction under section 26 (3)(c) of this 2024 Act.

(2) For each application approved under section 26 (5)(b) of this 2024 Act, the Housing and Community Services Department shall:

(a) Enter into a loan agreement with the sponsoring jurisdiction for a payment in an amount equal to the total of:

(A) Loan proceeds in an amount equal to the grant award for the application set under section 26 (3)(d) of this 2024 Act; and

(B) The administrative costs set forth in subsection (3) of this section; and

(b) Pay to the sponsoring jurisdiction the total amount set forth in paragraph (a) of this subsection out of the Housing Project Revolving Loan Fund established under section 35 of this 2024 Act.

(3) The administrative costs referred to in subsection (2)(a)(B) of this section are:

(a) An amount not greater than five percent of the loan proceeds to reimburse the sponsoring jurisdiction for the costs of administering the grant program, other than the costs of tax administration; and

(b) An amount equal to one percent of the loan proceeds to be transferred to the county in which the sponsoring jurisdiction is situated to reimburse the county for the costs of the tax administration of the grant program by the county tax officers.

(4) The Housing and Community Services Department may assign any and all loan amounts made under this section to the Department of Revenue for collection as provided in ORS 293.250.

(5) The Housing and Community Services Department may:

(a) Consult with the Oregon Business Development Department about any of the powers and duties conferred on the Housing and Community Services Department by sections 24 to 35 of this 2024 Act; and

(b) Adopt any rule it considers necessary or convenient for the administration of sections 24 to 35 of this 2024 Act by the Housing and Community Services Department.

SECTION 29. (1) Upon entering into a loan agreement with the Housing and Community Services Department under section 28 of this 2024 Act, a sponsoring jurisdiction shall offer a grant agreement to each developer whose application was approved under section 26 (5)(b) of this 2024 Act.

(2) The grant agreement shall:

(a) Include a grant award in the amount set under section 26 (3)(d) of this 2024 Act; and

(b) Contain terms that:

(A) Are required under sections 24 to 35 of this 2024 Act or the ordinance or resolution adopted by the sponsoring jurisdiction pursuant to section 25 of this 2024 Act.

(B) Do not conflict with sections 24 to 35 of this 2024 Act or the ordinance or resolution adopted by the sponsoring jurisdiction pursuant to section 25 of this 2024 Act.

(3) Upon entering into a grant agreement with a developer, a sponsoring jurisdiction shall adopt an ordinance or resolution setting forth the details of the eligible housing project that is the subject of the agreement, including but not limited to:

(a) A description of the eligible housing project;

(b) An itemized description of the eligible costs;

Enrolled Senate Bill 1537 (SB 1537-B)

(c) The amount and terms of the grant award;

(d) Written notice that the eligible housing project property is exempt from property taxation in accordance with section 30 of this 2024 Act; and

(e) A statement declaring that the grant has been awarded in response to the housing needs of communities within the sponsoring jurisdiction.

(4) Unless otherwise specified in the grant agreement, as soon as practicable after the ordinance or resolution required under subsection (3) of this section becomes effective, the sponsoring jurisdiction shall distribute the loan proceeds received from the department under section 28 (2)(a)(A) of this 2024 Act to the developer as the grant moneys awarded under this section.

(5) The sponsoring jurisdiction shall forward to the tax officers of the county in which the eligible housing project is located a copy of the grant agreement, the ordinance or resolution and any other material the sponsoring jurisdiction considers necessary for the tax officers to perform their duties under sections 24 to 35 of this 2024 Act or the ordinance or resolution.

(6) Upon request, the department may assist the sponsoring jurisdiction with, or perform on behalf of the sponsoring jurisdiction, any duty required under this section.

<u>SECTION 30.</u> (1) Upon receipt of the copy of a grant agreement and ordinance or resolution from the sponsoring jurisdiction under section 29 (5) of this 2024 Act, the assessor of the county in which eligible housing project property is located shall:

(a) Exempt the eligible housing project property in accordance with this section;

(b) Assess and tax the nonexempt property in the tax account as other similar property is assessed and taxed; and

(c) Submit a written report to the sponsoring jurisdiction setting forth the assessor's estimate of the amount of:

(A) The real market value of the exempt eligible housing project property; and

(B) The property taxes on the exempt eligible housing project property that would have been collected if the property were not exempt.

(2)(a) The exemption shall first apply to the first property tax year that begins after completion of the eligible housing project to which the grant relates.

(b) The eligible housing project property shall be disqualified from the exemption on the earliest of:

(A) July 1 of the property tax year immediately succeeding the date on which the fee payment obligation under section 32 of this 2024 Act that relates to the eligible housing project is repaid in full;

(B) The date on which the annual fee imposed on the fee payer under section 32 of this 2024 Act becomes delinquent;

(C) The date on which foreclosure proceedings are commenced as provided by law for delinquent nonexempt taxes assessed with respect to the tax account that includes the eligible housing project; or

(D) The date on which a condition specified in section 33 (1) of this 2024 Act occurs.

(c) After the eligible housing project property has been disqualified from the exemption under this subsection, the property shall be assessed and taxed as other similar property is assessed and taxed.

(3) For each tax year that the eligible housing project property is exempt from taxation, the assessor shall enter a notation on the assessment roll stating:

(a) That the property is exempt under this section; and

(b) The presumptive number of property tax years for which the exemption is granted, which shall be the term of the loan agreement relating to the eligible housing project set under section 26 (3)(c) of this 2024 Act.

Enrolled Senate Bill 1537 (SB 1537-B)

<u>SECTION 31.</u> (1) Repayment of loans made under section 28 of this 2024 Act shall begin, in accordance with section 32 of this 2024 Act, after completion of the eligible housing project funded by the grant to which the loan relates.

(2)(a) The sponsoring jurisdiction shall determine the date of completion of an eligible housing project.

(b)(A) If an eligible housing project is completed before July 1 of the assessment year, repayment shall begin with the property tax year that begins on July 1 of the assessment year.

(B) If an eligible housing project is completed on or after July 1 of the assessment year, repayment shall begin with the property tax year that begins on July 1 of the succeeding assessment year.

(c) After determining the date of completion under paragraph (a) of this subsection, the sponsoring jurisdiction shall notify the Housing and Community Services Department and the county tax officers of the determination.

(3) A loan shall remain outstanding until repaid in full.

<u>SECTION 32.</u> (1) The fee payer for eligible housing project property that has been granted exemption under section 30 of this 2024 Act shall pay an annual fee for the term that shall be the presumptive number of years for which the property is granted exemption under section 30 (3)(b) of this 2024 Act.

(2)(a) The amount of the fee for the first property tax year in which repayment of the loan is due under section 31 (1) of this 2024 Act shall equal the total of:

(A) The portion of the increment determined under section 27 (1)(c) of this 2024 Act that is attributable to the eligible housing project property to which the fee relates; and

(B) The administrative costs described in section 28 (3) of this 2024 Act divided by the term of the grant agreement entered into under section 29 of this 2024 Act.

(b) For each subsequent property tax year, the amount of the fee shall be 103 percent of the amount of the fee for the preceding property tax year.

(3)(a) Not later than July 15 of each property tax year during the term of the fee obligation, the sponsoring jurisdiction shall certify to the assessor each fee amount that became due under this section on or after July 16 of the previous property tax year from fee payers with respect to eligible housing projects located in the sponsoring jurisdiction.

(b) The assessor shall place each fee amount on the assessment and tax rolls of the county and notify:

(A) The sponsoring jurisdiction of each fee amount and the aggregate of all fee amounts imposed with respect to eligible housing project property located in the sponsoring jurisdiction.

(B) The Housing and Community Services Department of each fee amount and the aggregate of all fee amounts with respect to all eligible housing project property located in the county.

(4)(a) The assessor shall include on the tax statement of each tax account that includes exempt eligible housing project property the amount of the fee imposed on the fee payer with respect to the eligible housing project property.

(b) The fee shall be collected and enforced in the same manner as ad valorem property taxes, including nonexempt taxes, are collected and enforced.

(5)(a) For each property tax year in which a fee is payable under this section, the treasurer shall:

(A) Estimate the amount of operating taxes as defined in ORS 310.055 and local option taxes as defined in ORS 310.202 levied by fire districts that would have been collected on eligible housing project property if the property were not exempt;

(B) Distribute out of the fee moneys the amounts determined under subparagraph (A) of this paragraph to the respective fire districts when other ad valorem property taxes are distributed under ORS 311.395; and

(C) Transfer the net fee moneys to the Housing and Community Services Department for deposit in the Housing Project Revolving Loan Fund established under section 35 of this 2024 Act in repayment of the loans to which the fees relate.

(b) Nonexempt taxes shall be distributed in the same manner as other ad valorem property taxes are distributed.

(6) Any person with an interest in the eligible housing project property on the date on which any fee amount becomes due shall be jointly and severally liable for payment of the fee amount.

(7) Any loan amounts that have not been repaid when the fee payer has discharged its obligations in full under this section remain the obligation of the sponsoring jurisdiction that obtained the loan from the department under section 28 of this 2024 Act.

(8) Any fee amounts collected in excess of the loan amount shall be distributed in the same manner as other ad valorem property taxes are distributed.

<u>SECTION 33.</u> (1)(a) A developer that received a grant award under section 29 of this 2024 Act shall become liable for immediate payment of any outstanding annual fee payments imposed under section 32 of this 2024 Act for the entire term of the fee if:

(A) The developer has not completed the eligible housing project within three years following the date on which the grant moneys were distributed to the developer;

(B) The eligible housing project changes substantially from the project for which the developer's application was approved such that the project would not have been eligible for the grant; or

(C) The developer has not complied with a requirement specified in the grant agreement.

(b) The sponsoring jurisdiction may, in its sole discretion, extend the date on which the eligible housing project must be completed.

(2) If the sponsoring jurisdiction discovers that a developer willfully made a false statement or misrepresentation or willfully failed to report a material fact to obtain a grant with respect to an eligible housing project, the sponsoring jurisdiction may impose on the developer a penalty not to exceed 20 percent of the amount of the grant so obtained, plus any applicable interest and fees associated with the costs of collection.

(3) Any amounts imposed under subsection (1) or (2) of this section shall be a lien on the eligible housing project property and the nonexempt property in the tax account.

(4) The sponsoring jurisdiction shall provide written notice of any amounts that become due under subsections (1) and (2) of this section to the county tax officers and the Housing and Community Services Department.

(5)(a) Any and all amounts required to be paid under this section shall be considered to be liquidated and delinquent, and the Housing and Community Services Department shall assign such amounts to the Department of Revenue for collection as provided in ORS 293.250.

(b) Amounts collected under this subsection shall be deposited, net of any collection charges, in the Housing Project Revolving Loan Fund established under section 35 of this 2024 Act.

SECTION 34. (1) Not later than June 30 of each year in which a grant agreement entered into under section 29 of this 2024 Act is in effect, a developer that is party to the agreement shall submit a report to the sponsoring jurisdiction in which the eligible housing project is located that contains:

(a) The status of the construction or conversion of the eligible housing project property, including an estimate of the date of completion;

(b) An itemized description of the uses of the grant moneys; and

(c) Any information the sponsoring jurisdiction considers important for evaluating the eligible housing project and the developer's performance under the terms of the grant agreement.

(2) Not later than August 15 of each year, each sponsoring jurisdiction shall submit to the Housing and Community Services Department a report containing such information re-

lating to eligible housing projects within the sponsoring jurisdiction as the department requires.

(3)(a) Not later than November 15 of each year, the department shall submit, in the manner required under ORS 192.245, a report to the interim committees of the Legislative Assembly related to housing.

(b) The report shall set forth in detail:

(A) The information received from sponsoring jurisdictions under subsection (2) of this section;

(B) The status of the repayment of all outstanding loans made under section 28 of this 2024 Act and of the payment of all fees imposed under section 32 of this 2024 Act and all amounts imposed under section 33 of this 2024 Act; and

(C) The cumulative experience of the program developed and implemented under sections 24 to 35 of this 2024 Act.

(c) The report may include recommendations for legislation.

<u>SECTION 35.</u> (1) The Housing Project Revolving Loan Fund is established in the State Treasury, separate and distinct from the General Fund. Interest earned by the Housing Project Revolving Loan Fund shall be credited to the fund.

(2) Moneys in the fund may be invested as provided by ORS 293.701 to 293.857, and the earnings from the investments shall be credited to the fund.

(3) Moneys in the Housing Project Revolving Loan Fund shall consist of:

(a) Amounts appropriated or otherwise transferred or credited to the fund by the Legislative Assembly;

(b) Net fee moneys transferred under section 32 of this 2024 Act;

(c) Amounts deposited in the fund under section 33 of this 2024 Act;

(d) Interest and other earnings received on moneys in the fund; and

(e) Other moneys or proceeds of property from any public or private source that are transferred, donated or otherwise credited to the fund.

(4) Moneys in the Housing Project Revolving Loan Fund are continuously appropriated to the Housing and Community Services Department for the purpose of paying amounts determined under section 28 of this 2024 Act.

(5) Moneys in the Housing Project Revolving Loan Fund at the end of a biennium shall be retained in the fund and used for the purposes set forth in subsection (4) of this section.

SECTION 36. (1) The Housing and Community Services Department shall have developed and begun operating the loan program that the department is required to develop under section 28 of this 2024 Act, including regional trainings and outreach for jurisdictional partners, no later than June 30, 2025.

(2) In the first two years in which the loan program is operating, the department may not expend an amount in excess of two-thirds of the moneys appropriated to the department for the purpose under section 62 of this 2024 Act.

HOUSING LAND USE ADJUSTMENTS

SECTION 37. Sections 38 to 41 of this 2024 Act are added to and made a part of ORS chapter 197A.

SECTION 38. Mandatory adjustment to housing development standards. (1) As used in sections 38 to 41 of this 2024 Act:

(a) "Adjustment" means a deviation from an existing land use regulation.

(b) "Adjustment" does not include:

(A) A request to allow a use of property not otherwise permissible under applicable zoning requirements;

(B) Deviations from land use regulations or requirements related to accessibility, affordability, fire ingress or egress, safety, local tree codes, hazardous or contaminated site

clean-up, wildlife protection, or statewide land use planning goals relating to natural resources, natural hazards, the Willamette River Greenway, estuarine resources, coastal shorelands, beaches and dunes or ocean resources;

(C) A complete waiver of land use regulations or any changes beyond the explicitly requested and allowed adjustments; or

(D) Deviations to requirements related to the implementation of fire or building codes, federal or state air, water quality or surface, ground or stormwater requirements, or requirements of any federal, state or local law other than a land use regulation.

(2) Except as provided in section 39 of this 2024 Act, a local government shall grant a request for an adjustment in an application to develop housing as provided in this section. An application qualifies for an adjustment under this section only if the following conditions are met:

(a) The application is for a building permit or a quasi-judicial, limited or ministerial land use decision;

(b) The development is on lands zoned to allow for residential uses, including mixed-use residential;

(c) The residential development is for densities not less than those required under section 55 (3)(a)(C) of this 2024 Act;

(d) The development is within an urban growth boundary, not including lands that have not been annexed by a city;

(e) The development is of net new housing units in new construction projects, including:

(A) Single-family or multifamily;

(B) Mixed-use residential where at least 75 percent of the developed floor area will be used for residential uses;

(C) Manufactured dwelling parks;

(D) Accessory dwelling units; or

(E) Middle housing as defined in ORS 197A.420;

(f) The application requests not more than 10 distinct adjustments to development standards as provided in this section. A "distinct adjustment" means:

(A) An adjustment to one of the development standards listed in subsection (4) of this section where each discrete adjustment to a listed development standard that includes multiple component standards must be counted as an individual adjustment; or

(B) An adjustment to one of the development standards listed in subsection (5) of this section where each discrete adjustment to a listed development standard that includes multiple component standards must be counted as an individual adjustment; and

(g) The application states how at least one of the following criteria apply:

(A) The adjustments will enable development of housing that is not otherwise feasible due to cost or delay resulting from the unadjusted land use regulations;

(B) The adjustments will enable development of housing that reduces the sale or rental prices per residential unit;

(C) The adjustments will increase the number of housing units within the application;

(D) All of the units in the application are subject to an affordable housing covenant as described in ORS 456.270 to 456.295, making them affordable to moderate income households as defined in ORS 456.270 for a minimum of 30 years;

(E) At least 20 percent of the units in the application are subject to an affordable housing covenant as described in ORS 456.270 to 456.295, making them affordable to low income households as defined in ORS 456.270 for a minimum of 60 years;

(F) The adjustments will enable the provision of accessibility or visitability features in housing units that are not otherwise feasible due to cost or delay resulting from the unadjusted land use regulations; or

(G) All of the units in the application are subject to a zero equity, limited equity, or shared equity ownership model including resident-owned cooperatives and community land

trusts making them affordable to moderate income households as described in ORS 456.270 to 456.295 for a period of 90 years.

(3) A decision on an application for an adjustment made under this section is a limited land use decision. Only the applicant may appeal the decision. No notice of the decision is required if the application is denied, other than notice to the applicant. In implementing this subsection, a local government may:

(a) Use an existing process, or develop and apply a new process, that complies with the requirements of this subsection; or

(b) Directly apply the process set forth in this subsection.

(4) A local government shall grant an adjustment to the following development standards:

(a) Side or rear setbacks, for an adjustment of not more than 10 percent.

(b) For an individual development project, the common area, open space or area that must be landscaped on the same lot or parcel as the proposed housing, for a reduction of not more than 25 percent.

(c) Parking minimums.

(d) Minimum lot sizes, not more than a 10 percent adjustment, and including not more than a 10 percent adjustment to lot widths or depths.

(e) Maximum lot sizes, not more than a 10 percent adjustment, including not more than a 10 percent adjustment to lot width or depths and only if the adjustment results in:

(A) More dwelling units than would be allowed without the adjustment; and

(B) No reduction in density below the minimum applicable density.

(f) Building lot coverage requirements for up to a 10 percent adjustment.

(g) For manufactured dwelling parks, middle housing as defined in ORS 197A.420, multifamily housing and mixed-use residential housing:

(A) Requirements for bicycle parking that establish:

(i) The minimum number of spaces for use by the residents of the project, provided the application includes at least one-half space per residential unit; or

(ii) The location of the spaces, provided that lockable, covered bicycle parking spaces are within or adjacent to the residential development;

(B) For uses other than cottage clusters, as defined in ORS 197A.420 (1)(c)(D), building height maximums that:

(i) Are in addition to existing applicable height bonuses, if any; and

(ii) Are not more than an increase of the greater of:

(I) One story; or

(II) A 20 percent increase to base zone height with rounding consistent with methodology outlined in city code, if any;

(C) Unit density maximums, not more than an amount necessary to account for other adjustments under this section; and

(D) Prohibitions, for the ground floor of a mixed-use building, against:

(i) Residential uses except for one face of the building that faces the street and is within 20 feet of the street; and

(ii) Nonresidential active uses that support the residential uses of the building, including lobbies, day care, passenger loading, community rooms, exercise facilities, offices, activity spaces or live-work spaces, except for active uses in specifically and clearly defined mixed use areas or commercial corridors designated by local governments.

(5) A local government shall grant an adjustment to design standards that regulate:

(a) Facade materials, color or pattern.

(b) Facade articulation.

(c) Roof forms and materials.

(d) Entry and garage door materials.

(e) Garage door orientation, unless the building is adjacent to or across from a school or public park.

Enrolled Senate Bill 1537 (SB 1537-B)

(f) Window materials, except for bird-safe glazing requirements.

(g) Total window area, for up to a 30 percent adjustment, provided the application includes at least 12 percent of the total facade as window area.

(h) For manufactured dwelling parks, middle housing as defined in ORS 197A.420, multifamily housing and mixed-use residential:

(A) Building orientation requirements, not including transit street orientation requirements.

(B) Building height transition requirements, not more than a 50 percent adjustment from the base zone.

(C) Requirements for balconies and porches.

(D) Requirements for recesses and offsets.

SECTION 39. Mandatory adjustments exemption process. (1) A local government may apply to the Housing Accountability and Production Office for an exemption to section 38 of this 2024 Act only as provided in this section. After the application is made, section 38 of this 2024 Act does not apply to the applicant until the office denies the application or revokes the exemption.

(2) To qualify for an exemption under this section, the local government must demonstrate that:

(a) The local government reviews requested design and development adjustments for all applications for the development of housing that are under the jurisdiction of that local government;

(b) All listed development and design adjustments under section 38 (4) and (5) of this 2024 Act are eligible for an adjustment under the local government's process; and

(c)(A) Within the previous 5 years the city has approved 90 percent of received adjustment requests; or

(B) The adjustment process is flexible and accommodates project needs as demonstrated by testimonials of housing developers who have utilized the adjustment process within the previous five years.

(3) Upon receipt of an application under this section, the office shall allow for public comment on the application for a period of no less than 45 days. The office shall enter a final order on the adjustment exemption within 120 days of receiving the application. The approval of an application may not be appealed.

(4) In approving an exemption, the office may establish conditions of approval requiring that the city demonstrate that it continues to meet the criteria under subsection (2) of this section.

(5) Local governments with an approved or pending exemption under this section shall clearly and consistently notify applicants, including prospective applicants seeking to request an adjustment, that are engaged in housing development:

(a) That the local government is employing a local process in lieu of section 38 of this 2024 Act;

(b) Of the development and design standards for which an applicant may request an adjustment in a housing development application; and

(c) Of the applicable criteria for the adjustment application.

(6) In response to a complaint and following an investigation, the office may issue an order revoking an exemption issued under this section if the office determines that the local government is:

(a) Not approving adjustments as required by the local process or the terms of the exemption;

(b) Engaging in a pattern or practice of violating housing-related statutes or implementing policies that create unreasonable cost or delays to housing production under ORS 197.320 (13)(a); or

(c) Failing to comply with conditions of approval adopted under subsection (4) of this section.

SECTION 40. Temporary exemption authority. Before January 1, 2025, notwithstanding section 39 of this 2024 Act:

(1) Cities may deliver applications for exemption under section 39 of this 2024 Act to the Department of Land Conservation and Development; and

(2) The Department of Land Conservation and Development may perform any action that the Housing Accountability and Production Office may take under section 39 of this 2024 Act. Decisions and actions of the department under this section are binding on the office.

SECTION 41. <u>Reporting.</u> (1) A city required to provide a report under ORS 197A.110 shall include as part of that report information reasonably requested from the Department of Land Conservation and Development on residential development produced through approvals of adjustments granted under section 38 of this 2024 Act. The department may not develop a separate process for collecting this data or otherwise place an undue burden on local governments.

(2) On or before September 15 of each even-numbered year, the department shall provide a report to an interim committee of the Legislative Assembly related to housing in the manner provided in ORS 192.245 on the data collected under subsection (1) of this section. The committee shall invite the League of Oregon Cities to provide feedback on the report and the efficacy of section 38 of this 2024 Act.

SECTION 42. Operative date. Sections 38 to 41 of this 2024 Act become operative on January 1, 2025.

SECTION 43. Sunset. Sections 38 to 41 of this 2024 Act are repealed on January 2, 2032.

LIMITED LAND USE DECISIONS

SECTION 44. ORS 197.015 is amended to read:

197.015. As used in ORS chapters 195, 196, 197 and 197A, unless the context requires otherwise: (1) "Acknowledgment" means a commission order that certifies that a comprehensive plan and land use regulations, land use regulation or plan or regulation amendment complies with the goals or certifies that Metro land use planning goals and objectives, Metro regional framework plan, amendments to Metro planning goals and objectives or amendments to the Metro regional framework plan comply with the goals.

(2) "Board" means the Land Use Board of Appeals.

(3) "Carport" means a stationary structure consisting of a roof with its supports and not more than one wall, or storage cabinet substituting for a wall, and used for sheltering a motor vehicle.

(4) "Commission" means the Land Conservation and Development Commission.

(5) "Comprehensive plan" means a generalized, coordinated land use map and policy statement of the governing body of a local government that interrelates all functional and natural systems and activities relating to the use of lands, including but not limited to sewer and water systems, transportation systems, educational facilities, recreational facilities, and natural resources and air and water quality management programs. "Comprehensive" means all-inclusive, both in terms of the geographic area covered and functional and natural activities and systems occurring in the area covered by the plan. "General nature" means a summary of policies and proposals in broad categories and does not necessarily indicate specific locations of any area, activity or use. A plan is "coordinated" when the needs of all levels of governments, semipublic and private agencies and the citizens of Oregon have been considered and accommodated as much as possible. "Land" includes water, both surface and subsurface, and the air.

(6) "Department" means the Department of Land Conservation and Development.

(7) "Director" means the Director of the Department of Land Conservation and Development.(8) "Goals" means the mandatory statewide land use planning standards adopted by the com-

mission pursuant to ORS chapters 195, 196, 197 and 197A.

Enrolled Senate Bill 1537 (SB 1537-B)

(9) "Guidelines" means suggested approaches designed to aid cities and counties in preparation, adoption and implementation of comprehensive plans in compliance with goals and to aid state agencies and special districts in the preparation, adoption and implementation of plans, programs and regulations in compliance with goals. Guidelines are advisory and do not limit state agencies, cities, counties and special districts to a single approach.

(10) "Land use decision":

(a) Includes:

(A) A final decision or determination made by a local government or special district that concerns the adoption, amendment or application of:

(i) The goals;

(ii) A comprehensive plan provision;

(iii) A land use regulation; or

(iv) A new land use regulation;

(B) A final decision or determination of a state agency other than the commission with respect to which the agency is required to apply the goals; or

(C) A decision of a county planning commission made under ORS 433.763;

(b) Does not include a decision of a local government:

(A) That is made under land use standards that do not require interpretation or the exercise of policy or legal judgment;

(B) That approves or denies a building permit issued under clear and objective land use standards;

(C) That is a limited land use decision;

(D) That determines final engineering design, construction, operation, maintenance, repair or preservation of a transportation facility that is otherwise authorized by and consistent with the comprehensive plan and land use regulations;

(E) That is an expedited land division as described in ORS 197.360;

(F) That approves, pursuant to ORS 480.450 (7), the siting, installation, maintenance or removal of a liquefied petroleum gas container or receptacle regulated exclusively by the State Fire Marshal under ORS 480.410 to 480.460;

(G) That approves or denies approval of a final subdivision or partition plat or that determines whether a final subdivision or partition plat substantially conforms to the tentative subdivision or partition plan; or

(H) That a proposed state agency action subject to ORS 197.180 (1) is compatible with the acknowledged comprehensive plan and land use regulations implementing the plan, if:

(i) The local government has already made a land use decision authorizing a use or activity that encompasses the proposed state agency action;

(ii) The use or activity that would be authorized, funded or undertaken by the proposed state agency action is allowed without review under the acknowledged comprehensive plan and land use regulations implementing the plan; or

(iii) The use or activity that would be authorized, funded or undertaken by the proposed state agency action requires a future land use review under the acknowledged comprehensive plan and land use regulations implementing the plan;

(c) Does not include a decision by a school district to close a school;

(d) Does not include, except as provided in ORS 215.213 (13)(c) or 215.283 (6)(c), authorization of an outdoor mass gathering as defined in ORS 433.735, or other gathering of fewer than 3,000 persons that is not anticipated to continue for more than 120 hours in any three-month period; and

(e) Does not include:

(A) A writ of mandamus issued by a circuit court in accordance with ORS 215.429 or 227.179;

(B) Any local decision or action taken on an application subject to ORS 215.427 or 227.178 after a petition for a writ of mandamus has been filed under ORS 215.429 or 227.179; or

(C) A state agency action subject to ORS 197.180 (1), if:

Enrolled Senate Bill 1537 (SB 1537-B)

(i) The local government with land use jurisdiction over a use or activity that would be authorized, funded or undertaken by the state agency as a result of the state agency action has already made a land use decision approving the use or activity; or

(ii) A use or activity that would be authorized, funded or undertaken by the state agency as a result of the state agency action is allowed without review under the acknowledged comprehensive plan and land use regulations implementing the plan.

(11) "Land use regulation" means any local government zoning ordinance, land division ordinance adopted under ORS 92.044 or 92.046 or similar general ordinance establishing standards for implementing a comprehensive plan.

(12)(**a**) "Limited land use decision"[:]

 $[(\alpha)]$ means a final decision or determination made by a local government pertaining to a site within an urban growth boundary that concerns:

(A) The approval or denial of a tentative subdivision or partition plan, as described in ORS 92.040 (1).

(B) The approval or denial of an application based on discretionary standards designed to regulate the physical characteristics of a use permitted outright, including but not limited to site review and design review.

(C) The approval or denial of an application for a replat.

(D) The approval or denial of an application for a property line adjustment.

(E) The approval or denial of an application for an extension, alteration or expansion of a nonconforming use.

(b) **"Limited land use decision"** does not mean a final decision made by a local government pertaining to a site within an urban growth boundary that concerns approval or denial of a final subdivision or partition plat or that determines whether a final subdivision or partition plat substantially conforms to the tentative subdivision or partition plan.

(13) "Local government" means any city, county or Metro or an association of local governments performing land use planning functions under ORS 195.025.

(14) "Metro" means a metropolitan service district organized under ORS chapter 268.

(15) "Metro planning goals and objectives" means the land use goals and objectives that Metro may adopt under ORS 268.380 (1)(a). The goals and objectives do not constitute a comprehensive plan.

(16) "Metro regional framework plan" means the regional framework plan required by the 1992 Metro Charter or its separate components. Neither the regional framework plan nor its individual components constitute a comprehensive plan.

(17) "New land use regulation" means a land use regulation other than an amendment to an acknowledged land use regulation adopted by a local government that already has a comprehensive plan and land regulations acknowledged under ORS 197.251.

(18) "Person" means any individual, partnership, corporation, association, governmental subdivision or agency or public or private organization of any kind. The Land Conservation and Development Commission or its designee is considered a person for purposes of appeal under ORS chapters 195, 197 and 197A.

(19) "Special district" means any unit of local government, other than a city, county, Metro or an association of local governments performing land use planning functions under ORS 195.025, authorized and regulated by statute and includes but is not limited to water control districts, domestic water associations and water cooperatives, irrigation districts, port districts, regional air quality control authorities, fire districts, school districts, hospital districts, mass transit districts and sanitary districts.

(20) "Urban growth boundary" means an acknowledged urban growth boundary contained in a city or county comprehensive plan or adopted by Metro under ORS 268.390 (3).

(21) "Urban unincorporated community" means an area designated in a county's acknowledged comprehensive plan as an urban unincorporated community after December 5, 1994.

Enrolled Senate Bill 1537 (SB 1537-B)

(22) "Voluntary association of local governments" means a regional planning agency in this state officially designated by the Governor pursuant to the federal Office of Management and Budget Circular A-95 as a regional clearinghouse.

(23) "Wetlands" means those areas that are inundated or saturated by surface or ground water at a frequency and duration that are sufficient to support, and that under normal circumstances do support, a prevalence of vegetation typically adapted for life in saturated soil conditions.

SECTION 45. ORS 197.195 is amended to read:

197.195. (1) A limited land use decision shall be consistent with applicable provisions of city or county comprehensive plans and land use regulations. Such a decision may include conditions authorized by law. Within two years of September 29, 1991, cities and counties shall incorporate all comprehensive plan standards applicable to limited land use decisions into their land use regulations. A decision to incorporate all, some, or none of the applicable comprehensive plan standards into land use regulations shall be undertaken as a post-acknowledgment amendment under ORS 197.610 to 197.625. If a city or county does not incorporate its comprehensive plan provisions into its land use regulations, the comprehensive plan provisions may not be used as a basis for a decision by the city or county or on appeal from that decision.

(2) A limited land use decision is not subject to the requirements of ORS 197.797.

(3) A limited land use decision is subject to the requirements of paragraphs (a) to (c) of this subsection.

(a) In making a limited land use decision, the local government shall follow the applicable procedures contained within its acknowledged comprehensive plan and land use regulations and other applicable legal requirements.

(b) For limited land use decisions, the local government shall provide written notice to owners of property within 100 feet of the entire contiguous site for which the application is made. The list shall be compiled from the most recent property tax assessment roll. For purposes of review, this requirement shall be deemed met when the local government can provide an affidavit or other certification that such notice was given. Notice shall also be provided to any neighborhood or community organization recognized by the governing body and whose boundaries include the site.

(c) The notice and procedures used by local government shall:

(A) Provide a 14-day period for submission of written comments prior to the decision;

(B) State that issues which may provide the basis for an appeal to the Land Use Board of Appeals shall be raised in writing prior to the expiration of the comment period. Issues shall be raised with sufficient specificity to enable the decision maker to respond to the issue;

(C) List, by commonly used citation, the applicable criteria for the decision;

(D) Set forth the street address or other easily understood geographical reference to the subject property;

(E) State the place, date and time that comments are due;

(F) State that copies of all evidence relied upon by the applicant are available for review, and that copies can be obtained at cost;

(G) Include the name and phone number of a local government contact person;

(H) Provide notice of the decision to the applicant and any person who submits comments under subparagraph (A) of this paragraph. The notice of decision must include an explanation of appeal rights; and

(I) Briefly summarize the local decision making process for the limited land use decision being made.

(4) Approval or denial of a limited land use decision shall be based upon and accompanied by a brief statement that explains the criteria and standards considered relevant to the decision, states the facts relied upon in rendering the decision and explains the justification for the decision based on the criteria, standards and facts set forth.

(5) A local government may provide for a hearing before the local government on appeal of a limited land use decision under this section. The hearing may be limited to the record developed pursuant to the initial hearing under subsection (3) of this section or may allow for the introduction

of additional testimony or evidence. A hearing on appeal that allows the introduction of additional testimony or evidence shall comply with the requirements of ORS 197.797. Written notice of the decision rendered on appeal shall be given to all parties who appeared, either orally or in writing, before the hearing. The notice of decision shall include an explanation of the rights of each party to appeal the decision.

(6) A city shall apply the procedures in this section, and only the procedures in this section, to a limited land use decision, even if the city has not incorporated limited land use decisions into land use regulations, as required by ORS 197.646 (3), except that a limited land use decision that is made under land use standards that do not require interpretation or the exercise of policy or legal judgment may be made by city staff using a ministerial process.

SECTION 45a. Section 46 of this 2024 Act is added to and made a part of ORS chapter 197.

SECTION 46. Applicability of limited land use decision to housing development. (1) The Housing Accountability and Production Office may approve a hardship exemption or time extension to ORS 197.195 (6), during which time ORS 197.195 (6) does not apply to decisions by a local government.

(2) The office may grant an exemption or time extension only if the local government demonstrates that a substantial hardship would result from the increased costs or staff capacity needed to implement procedures as required under ORS 197.195 (6).

(3) The office shall review exemption or time extension requests under the deadlines provided in section 39 (3) of this 2024 Act.

SECTION 47. Sunset. Section 46 of this 2024 Act is repealed on January 2, 2032.

SECTION 47a. Operative date. Section 46 of this 2024 Act and the amendments to ORS 197.015 and 197.195 by sections 44 and 45 of this 2024 Act become operative on January 1, 2025.

ONE-TIME SITE ADDITIONS TO URBAN GROWTH BOUNDARIES

SECTION 48. Sections 49 to 59 of this 2024 Act are added to and made a part of ORS chapter 197A.

SECTION 49. Definitions. As used in sections 49 to 59 of this 2024 Act:

(1) "Net residential acre" means an acre of residentially designated buildable land, not including rights of way for streets, roads or utilities or areas not designated for development due to natural resource protections or environmental constraints.

(2) "Site" means a lot or parcel or contiguous lots or parcels, or both, with or without common ownership.

<u>SECTION 50.</u> City addition of sites outside of Metro. (1) Notwithstanding any other provision of ORS chapter 197A, a city outside of Metro may add a site to the city's urban growth boundary under sections 49 to 59 of this 2024 Act, if:

(a) The site is adjacent to the existing urban growth boundary of the city or is separated from the existing urban growth boundary by only a street or road;

(b) The site is:

(A) Designated as an urban reserve under ORS 197A.230 to 197A.250, including a site whose designation is adopted under ORS 197.652 to 197.658;

(B) Designated as nonresource land; or

(C) Subject to an acknowledged exception to a statewide land use planning goal relating to farmland or forestland;

(c) The city has not previously adopted an urban growth boundary amendment or exchange under sections 49 to 59 of this 2024 Act;

(d) The city has demonstrated a need for the addition under section 52 of this 2024 Act;

(e) The city has requested and received an application as required under sections 53 and 54 of this 2024 Act;

(f) The total acreage of the site:

Enrolled Senate Bill 1537 (SB 1537-B)

(A) For a city with a population of 25,000 or greater, does not exceed 100 net residential acres; or

(B) For a city with a population of less than 25,000, does not exceed 50 net residential acres; and

(g)(A) The city has adopted a binding conceptual plan for the site that satisfies the requirements of section 55 of this 2024 Act; or

(B) The added site does not exceed 15 net residential acres and satisfies the requirements of section 56 of this 2024 Act.

(2) A county shall approve an amendment to an urban growth boundary made under this section that complies with sections 49 to 59 of this 2024 Act and shall cooperate with a city to facilitate the coordination of functions under ORS 195.020 to facilitate the city's annexation and the development of the site. The county's decision is not a land use decision.

(3) Notwithstanding ORS 197.626, an action by a local government under sections 49 to 59 of this 2024 Act is not a land use decision as defined in ORS 197.015.

<u>SECTION 51.</u> Petition for additions of sites to Metro urban growth boundary. (1) A city within Metro may petition Metro to add a site within the Metro urban growth boundary if the site:

(a) Satisfies the requirements of section 50 (1) of this 2024 Act; and

(b) Is designated as an urban reserve.

(2)(a) Within 120 days of receiving a petition under this section, Metro shall determine whether the site would substantially comply with the applicable provisions of sections 49 to 59 of this 2024 Act.

(b) If Metro determines that a petition does not substantially comply, Metro shall:

(A) Notify the city of deficiencies in the petition, specifying sufficient detail to allow the city to remedy any deficiency in a subsequent resubmittal; and

(B) Allow the city to amend its conceptual plan and resubmit it as a petition to Metro under this section.

(c) If Metro determines that a petition does comply, notwithstanding any other provision of ORS chapter 197A, Metro shall adopt amendments to its urban growth boundary to include the site in the petition, unless the amendment would result in more than 300 total net residential acres added under this subsection.

(3) If the net residential acres included in petitions that Metro determines are in compliance on or before July 1, 2025, total less than 300 net residential acres, Metro shall adopt amendments to its urban growth boundary under subsection (2)(c) of this section:

(a) On or before November 1, 2025, for all petitions deemed compliant on or before July 1, 2025; or

(b) Within 120 days after a petition is deemed compliant after July 1, 2025, in the order in which the petitions are received.

(4) If the net residential acres included in petitions that Metro determines are in compliance on or before July 1, 2025, total 300 or more net residential acres, on or before January 1, 2027, Metro shall adopt amendments to its urban growth boundary under subsection (2)(c) of this section to include the sites in those petitions that Metro determines will:

(a) Best comply with the provisions of section 55 of this 2024 Act; and

(b) Maximize the development of needed housing.

(5) Metro may not conduct a hearing to review or select petitions or adopt amendments to its urban growth boundary under this section.

<u>SECTION 52.</u> <u>City demonstration of need.</u> A city may not add, or petition to add, a site under sections 49 to 59 of this 2024 Act, unless:

(1) The city has demonstrated a need for additional land based on the following factors:
 (a)(A) In the previous 20 years there have been no urban growth boundary expansions for residential use adopted by a city or by Metro in a location adjacent to the city; and

Enrolled Senate Bill 1537 (SB 1537-B)

(B) The city does not have within the existing urban growth boundary an undeveloped, contiguous tract that is zoned for residential use that is larger than 20 net residential acres; or

(b) Within urban growth boundary expansion areas for residential use adopted by the city over the previous 20 years, or by Metro in locations adjacent to the city, 75 percent of the lands either:

(A) Are developed; or

(B) Have an acknowledged comprehensive plan with land use designations in preparation for annexation and have a public facilities plan and associated financing plan.

(2) The city has demonstrated a need for affordable housing, based on:

(a) Having a greater percentage of severely cost-burdened households than the average for this state based on the Comprehensive Housing Affordability Strategy data from the United States Department of Housing and Urban Development; or

(b) At least 25 percent of the renter households in the city being severely rent burdened as indicated under the most recent housing equity indicator data under ORS 456.602 (2)(g).

<u>SECTION 53.</u> <u>City solicitation of site applications.</u> (1) Before a city may select a site for inclusion within the city's or Metro's urban growth boundary under sections 49 to 59 of this 2024 Act, a city must provide public notice that includes:

(a) The city's intention to select a site for inclusion within the city's urban growth boundary.

(b) Each basis under which the city has determined that it qualifies to include a site under section 52 of this section.

(c) A deadline for submission of applications under this section that is at least 45 days following the date of the notice.

(d) A description of the information, form and format required of an application, including the requirements of section 55 (2) of this 2024 Act.

(2) A copy of the notice of intent under this section must be provided to:

(a) Each county in which the city resides;

(b) Each special district providing urban services within the city's urban growth boundary;

(c) The Department of Land Conservation and Development; and

(d) Metro, if the city is within Metro.

SECTION 54. City review of site applications. (1) After the deadline for submission of applications established under section 55 of this 2024 Act, the city shall:

(a) Review applications filed for compliance with sections 49 to 59 of this 2024 Act.

(b) For each completed application that complies with sections 49 to 59 of this 2024 Act, provide notice to the residents of the proposed site area who were not signatories to the application.

(c) Provide opportunities for public participation in selecting a site, including, at least:

(A) One public comment period;

(B)(i) One meeting of the city's planning commission at which public testimony is considered;

(ii) One meeting of the city's council at which public testimony is considered; or

(iii) One public open house; and

(C) Notice on the city's website or published in a paper of record at least 14 days before:

(i) A meeting under subparagraph (B) of this paragraph; and

(ii) The beginning of a comment period under subparagraph (A) of this paragraph.

(d) Consult with, request necessary information from and provide the opportunity for written comment from:

(A) The owners of each lot or parcel within the site;

(B) If the city does not currently exercise land use jurisdiction over the entire site, the governing body of each county with land use jurisdiction over the site;

Enrolled Senate Bill 1537 (SB 1537-B)

(C) Any special district that provides urban services to the site; and

(D) Any public or private utility that provides utilities to the site.

(2) An application filed under this section must:

(a) Be completed for each property owner or group of property owners that are proposing an urban growth boundary amendment under sections 49 to 59 of this 2024 Act;

(b) Be in writing in a form and format as required by the city;

(c) Specify the lots or parcels that are the subject of the application;

(d) Be signed by all owners of lots or parcels included within the application; and

(e) Include each owner's signed consent to annexation of the properties if the site is added to the urban growth boundary.

(3) If the city has received approval from all property owners of such lands, in writing in a form and format specified by the city, the governing body of the city may select an application and the city shall adopt a conceptual plan as described in section 55 of this 2024 Act for all or a portion of the lands contained within the application.

(4) A conceptual plan adopted under subsection (3) of this section must include findings identifying reasons for inclusion of lands within the conceptual plan and reasons why lands, if any, submitted as part of an application that was partially approved were not included within the conceptual plan.

SECTION 55. Conceptual plan for added sites. (1) As used in this section:

(a) "Affordable units" means residential units described in subsection (3)(f)(A) or (4) of this section.

(b) "Market rate units" means residential units other than affordable units.

(2) Before adopting an urban growth boundary amendment under section 50 of this 2024 Act or petitioning Metro under section 51 of this 2024 Act, for a site larger than 15 net residential acres, a city shall adopt a binding conceptual plan as an amendment to its comprehensive plan.

(3) The conceptual plan must:

(a) Establish the total net residential acres within the site and must require for those residential areas:

(A) A diversity of housing types and sizes, including middle housing, accessible housing and other needed housing;

(B) That the development will be on lands zoned for residential or mixed-use residential uses; and

(C) The development will be built at net residential densities not less than:

(i) Seventeen dwelling units per net residential acre if sited within the Metro urban growth boundary;

(ii) Ten units per net residential acre if sited in a city with a population of 30,000 or greater;

(iii) Six units per net residential acre if sited in a city with a population of 2,500 or greater and less than 30,000; or

(iv) Five units per net residential acre if sited in a city with a population less than 2,500;

(b) Designate within the site:

(A) Recreation and open space lands; and

(B) Lands for commercial uses, either separate or as a mixed use, that:

(i) Primarily serve the immediate surrounding housing;

(ii) Provide goods and services at a smaller scale than provided on typical lands zoned for commercial use; and

(iii) Are provided at the minimum amount necessary to support and integrate viable commercial and residential uses;

(c) If the city has a population of 5,000 or greater, include a transportation network for the site that provides diverse transportation options, including walking, bicycling and transit use if public transit services are available, as well as sufficient connectivity to existing and

planned transportation network facilities as shown in the local government's transportation system plan as defined in Land Conservation and Development Commission rules;

(d) Demonstrate that protective measures will be applied to the site consistent with the statewide land use planning goals for:

- (A) Open spaces, scenic and historic areas or natural resources;
- (B) Air, water and land resources quality;
- (C) Areas subject to natural hazards;
- (D) The Willamette River Greenway;
- (E) Estuarine resources;
- (F) Coast shorelands; or
- (G) Beaches and dunes;

(e) Include a binding agreement among the city, each owner within the site and any other necessary public or private utility provider, local government or district, as defined in ORS 195.060, or combination of local governments and districts that the site will be served with all necessary urban services as defined in ORS 195.065, or an equivalent assurance; and

(f) Include requirements that ensure that:

(A) At least 30 percent of the residential units are subject to affordability restrictions, including but not limited to affordable housing covenants, as described in ORS 456.270 to 456.295, that require for a period of not less than 60 years that the units be:

(i) Available for rent, with or without government assistance, by households with an income of 80 percent or less of the area median income as defined in ORS 456.270; or

(ii) Available for purchase, with or without government assistance, by households with an income of 130 percent or less of the area median income;

(B) The construction of all affordable units has commenced before the city issues certificates of occupancy to the last 15 percent of market rate units;

(C) All common areas and amenities are equally available to residents of affordable units and of market rate units and properties designated for affordable units are dispersed throughout the site; and

(D) The requirement for affordable housing units is recorded before the building permits are issued for any property within the site, and the requirements contain financial penalties for noncompliance.

(4) A city may require greater affordability requirements for residential units than are required under subsection (3)(f)(A) of this section, provided that the city significantly and proportionally offsets development costs related to:

(a) Permits or fees;

(b) System development charges;

(c) Property taxes; or

(d) Land acquisition and predevelopment costs.

<u>SECTION 56.</u> <u>Alternative for small additions.</u> (1) A city that intends to add 15 net residential acres or less is not required to adopt a conceptual plan under section 55 of this 2024 Act if the city has entered into:

(a) Enforceable and recordable agreements with each landowner of a property within the site to ensure that the site will comply with the affordability requirements described in section 55 (3)(f) of this 2024 Act; and

(b) A binding agreement with each owner within the site and any other necessary public or private utility provider, local government or district, as defined in ORS 195.060, or combination of local governments and districts to ensure that the site will be served with all necessary urban services as defined in ORS 195.065.

(2) This section does not apply to a city within Metro.

SECTION 57. Department approval of site additions. (1) Within 21 days after the adoption of an amendment to an urban growth boundary or the adoption or amendment of a conceptual plan under sections 49 to 59 of this 2024 Act, and the approval by a county if required

Enrolled Senate Bill 1537 (SB 1537-B)

under section 50 (2) of this 2024 Act, the conceptual plan or amendment must be submitted to the Department of Land Conservation and Development for review. The submission must be made by:

(a) The city, for an amendment under section 50 or 58 of this 2024 Act; or

(b) Metro, for an amendment under section 51 or 58 of this 2024 Act.

(2) Within 60 days after receiving a submittal under subsection (1) of this section, the department shall:

(a) Review the submittal for compliance with the provisions of sections 49 to 59 of this 2024 Act.

(b)(A) If the submittal substantially complies with the provisions of sections 49 to 59 of this 2024 Act, issue an order approving the submittal; or

(B) If the submittal does not substantially comply with the provisions of sections 49 to 59 of this 2024 Act, issue an order remanding the submittal to the city or to Metro with a specific determination of deficiencies in the submittal and with sufficient detail to identify a specific remedy for any deficiency in a subsequent resubmittal.

(3) If a conceptual plan is remanded to Metro under subsection (2)(b) of this section:

(a) The department shall notify the city; and

(b) The city may amend its conceptual plan and resubmit a petition to Metro under section 51 of this 2024 Act.

(4) Judicial review of the department's order:

(a) Must be as a review of orders other than a contested case under ORS 183.484; and

(b) May be initiated only by the city or an owner of a proposed site.

(5) Following the approval of a submittal under this section, a local government must include the added lands in any future inventory of buildable lands or determination of housing capacity under ORS 197A.270, 197A.280, 197A.335 or 197A.350.

SECTION 58. Alternative urban growth boundary land exchange. (1) In lieu of amending its urban growth boundary under any other process provided by sections 49 to 59 of this 2024 Act, Metro or a city outside of Metro may amend its urban growth boundary to add one or more sites described in section 51 (1)(a) and (b) of this 2024 Act to the urban growth boundary and to remove one or more tracts of land from the urban growth boundary as provided in this section.

(2) The acreage of the added site and removed lands must be roughly equivalent.

(3) The removed lands must have been zoned for residential uses.

(4) The added site must be zoned for residential uses at the same or greater density than the removed lands.

(5)(a) Except as provided in paragraph (b) of this subsection, land may be removed from an urban growth boundary under this section without landowner consent.

(b) A landowner may not appeal the removal of the landowner's land from an urban growth boundary under this section unless the landowner agrees to enter into a recorded agreement with Metro or the city in which the landowner would consent to annexation and development of the land within 20 years if the land remains in the urban growth boundary.

(6) Review of an exchange of lands made under this section may only be made by:

(a) For cities outside of Metro, the county as provided in section 50 (2) of this 2024 Act and by the Department of Land Conservation and Development, subject to judicial review, as provided in section 57 of this 2024 Act; or

(b) For Metro, the Department of Land Conservation and Development, subject to judicial review, as provided in section 57 of this 2024 Act.

(7) Sections 50 (1)(d) to (g), 52, 53, 54, 55 and 56 of this 2024 Act do not apply to a site addition made under this section.

SECTION 59. Reporting on added sites. A city for which an amendment was made to an urban growth boundary and approved under sections 49 to 59 of this 2024 Act shall submit a

report describing the status of development within the included area to the Department of Land Conservation and Development every two years until:

(1) January 2, 2033; or

(2) The city determines that development consistent with the acknowledged conceptual plan is deemed complete.

SECTION 60. Sunset. Sections 49 to 59 of this 2024 Act are repealed on January 2, 2033.

APPROPRIATIONS

SECTION 61. Appropriation and expenditure limitation to Department of Land Conservation and Development. (1) In addition to and not in lieu of any other appropriation, there is appropriated to the Department of Land Conservation and Development, for the biennium ending June 30, 2025, out of the General Fund, the amount of \$5,629,017, for deposit into the Housing Accountability and Production Office Fund, established under section 4 of this 2024 Act, to take any action to implement sections 1 to 5, 16, 38 to 41, 46 and 49 to 59 of this 2024 Act and the amendments to ORS 183.471, 197.015, 197.195, 197.335, 215.427 and 227.178 by sections 8, 9, 44, 45, 64 and 65 of this 2024 Act.

(2) In addition to and not in lieu of any other appropriation, there is appropriated to the Department of Land Conservation and Development, for the biennium ending June 30, 2025, out of the General Fund, the amount of \$5,000,000, for deposit into the Housing Accountability and Production Office Fund, established under section 4 of this 2024 Act, for the Housing Accountability and Production Office, established under section 1 of this 2024 Act, to provide technical assistance, including grants, under section 1 (2) of this 2024 Act and to provide required studies under section 5 of this 2024 Act.

(3) Notwithstanding any other law limiting expenditures, the amount of \$10,629,017 is established for the biennium ending June 30, 2025, as the maximum amount for payment of expenses by the Department of Land Conservation and Development from the Housing Accountability and Production Office Fund established under section 4 of this 2024 Act.

SECTION 62. Appropriation and expenditure limitation to Housing and Community Services Department. (1) In addition to and not in lieu of any other appropriation, there is appropriated to the Housing and Community Services Department, for the biennium ending June 30, 2025, out of the General Fund, the amount of \$75,000,000, for deposit into the Housing Project Revolving Loan Fund established under section 35 of this 2024 Act.

(2) Notwithstanding any other provision of law, the General Fund appropriation made to the Housing and Community Services Department by section 1, chapter 390, Oregon Laws 2023, for the biennium ending June 30, 2025, is increased by \$878,071 for administrative expenses related to the Housing Project Revolving Loan Fund established under section 35 of this 2024 Act.

(3) Notwithstanding any other law limiting expenditures, the amount of \$24,750,000 is established for the biennium ending June 30, 2025, as the maximum amount for payment of expenses by the Housing and Community Services Department from the Housing Project Revolving Loan Fund established under section 35 of this 2024 Act.

SECTION 63. Appropriation and expenditure limitation to Oregon Business Development Department. (1) In addition to and not in lieu of any other appropriation, there is appropriated to the Oregon Business Development Department, for the biennium ending June 30, 2025, out of the General Fund, the amount of \$3,000,000, for deposit into the Housing Infrastructure Support Fund established under section 14 of this 2024 Act.

(2) Notwithstanding any other law limiting expenditures, the amount of \$3,000,000 is established for the biennium ending June 30, 2025, as the maximum amount for payment of expenses by the Oregon Business Development Department from the Housing Infrastructure Support Fund established under section 14 of this 2024 Act.

SECTION 63a. Expenditure limitation to Department of Consumer and Business Services. Notwithstanding any other law limiting expenditures, the limitation on expenditures established by section 1 (6), chapter 354, Oregon Laws 2023, for the biennium ending June 30, 2025, as the maximum limit for payment of expenses from fees, moneys or other revenues, including Miscellaneous Receipts, but excluding lottery funds and federal funds, collected or received by the Department of Consumer and Business Services, for Building Codes Division, is increased by \$296,944, to support operations of the Housing Accountability and Production Office established under section 1 of this 2024 Act.

CONFORMING AMENDMENTS

SECTION 64. ORS 197.335, as amended by section 17, chapter 13, Oregon Laws 2023, is amended to read:

197.335. (1) [An order issued under ORS 197.328 and the copy of the order mailed] **The Land Conservation and Development Commission shall mail a copy of an enforcement order** to the local government, state agency or special district. **An order** must set forth:

(a) The nature of the noncompliance, including, but not limited to, the contents of the comprehensive plan or land use regulation, if any, of a local government that do not comply with the goals or the contents of a plan, program or regulation affecting land use adopted by a state agency or special district that do not comply with the goals. In the case of a pattern or practice of decisionmaking, the order must specify the decision-making that constitutes the pattern or practice, including specific provisions the [Land Conservation and Development] commission believes are being misapplied.

(b) The specific lands, if any, within a local government for which the existing plan or land use regulation, if any, does not comply with the goals.

(c) The corrective action decided upon by the commission, including the specific requirements, with which the local government, state agency or special district must comply. In the case of a pattern or practice of decision-making, the commission may require revisions to the comprehensive plan, land use regulations or local procedures which the commission believes are necessary to correct the pattern or practice. Notwithstanding the provisions of this section, except as provided in subsection (3)(c) of this section, an enforcement order does not affect:

(A) Land use applications filed with a local government prior to the date of adoption of the enforcement order unless specifically identified by the order;

(B) Land use approvals issued by a local government prior to the date of adoption of the enforcement order; or

(C) The time limit for exercising land use approvals issued by a local government prior to the date of adoption of the enforcement order.

(2) Judicial review of a final order of the commission is governed by the provisions of ORS chapter 183 applicable to contested cases except as otherwise stated in this section. The commission's final order must include a clear statement of findings which set forth the basis for the order. Where a petition to review the order has been filed in the Court of Appeals, the commission shall transmit to the court the entire administrative record of the proceeding under review. Notwithstanding ORS 183.482 (3) relating to a stay of enforcement of an agency order, an appellate court, before it may stay an order of the commission, shall give due consideration to the public interest in the continued enforcement of the commission's order and may consider testimony or affidavits thereon. Upon review, an appellate court may affirm, reverse, modify or remand the order. The court shall reverse, modify or remand the order only if it finds:

(a) The order to be unlawful in substance or procedure, but an error in procedure is not cause for reversal, modification or remand unless the court finds that substantial rights of any party were prejudiced thereby;

(b) The order to be unconstitutional;

(c) The order is invalid because it exceeds the statutory authority of the agency; or

Enrolled Senate Bill 1537 (SB 1537-B)

(d) The order is not supported by substantial evidence in the whole record.

(3)(a) If the commission finds that in the interim period during which a local government, state agency or special district would be bringing itself into compliance with the commission's order [under ORS 197.320 or subsection (2) of this section] it would be contrary to the public interest in the conservation or sound development of land to allow the continuation of some or all categories of land use decisions or limited land use decisions, it shall, as part of its order, limit, prohibit or require the approval by the local government of applications for subdivisions, partitions, building permits, limited land use decisions or land use decisions are brought into compliance. The commission may issue an order that requires review of local decisions by a hearings officer or the Department of Land Conservation and Development before the local decision becomes final.

(b) Any requirement under this subsection may be imposed only if the commission finds that the activity, if continued, aggravates the goal, comprehensive plan or land use regulation violation and that the requirement is necessary to correct the violation.

(c) The limitations on enforcement orders under subsection (1)(c)(B) of this section do not affect the commission's authority to limit, prohibit or require application of specified criteria to subsequent land use decisions involving land use approvals issued by a local government prior to the date of adoption of the enforcement order.

(4) As part of its order [under ORS 197.320 or subsection (2) of this section], the commission may withhold grant funds from the local government to which the order is directed. As part of an order issued under this section, the commission may notify the officer responsible for disbursing state-shared revenues to withhold that portion of state-shared revenues to which the local government is entitled under ORS 221.770, 323.455, 366.762 and 366.800 and ORS chapter 471 which represents the amount of state planning grant moneys previously provided the local government by the commission. The officer responsible for disbursing state-shared revenues shall withhold state-shared revenues as outlined in this section and shall release funds to the local government or department when notified to so do by the commission or its designee. The commission may retain a portion of the withheld revenues to cover costs of providing services incurred under the order, including use of a hearings officer or staff resources to monitor land use decisions and limited land use decisions or conduct hearings. The remainder of the funds withheld under this provision shall be released to the local government upon completion of requirements of the [commission] enforcement order.

(5)(a) As part of its order under this section, the commission may notify the officer responsible for disbursing funds from any grant or loan made by a state agency to withhold such funds from a special district to which the order is directed. The officer responsible for disbursing funds shall withhold funds as outlined in this section and shall release funds to the special district or department when notified to do so by the commission.

(b) The commission may retain a portion of the funds withheld to cover costs of providing services incurred under the order, including use of a hearings officer or staff resources to monitor land use decisions and limited land use decisions or conduct hearings. The remainder of the funds withheld under this provision shall be released to the special district upon completion of the requirements of the commission order.

(6) As part of its order under this section, upon finding a city failed to comply with ORS 197.320 (13), the commission may, consistent with the principles in ORS 197A.130 (1), require the city to:

(a) Comply with the housing acceleration agreement under ORS 197A.130 (6).

(b) Take specific actions that are part of the city's housing production strategy under ORS 197A.100.

(c) Impose appropriate models that have been developed by department, including model ordinances, procedures, actions or anti-displacement measures.

(d) Reduce maximum timelines for review of needed housing or specific types of housing or affordability levels, [*including*] through ministerial approval or any other expedited existing approval process.

(e) Take specific actions to waive or amend local ordinances.

Enrolled Senate Bill 1537 (SB 1537-B)

(f) Forfeit grant funds under subsection (4) of this section.

(7) The commission may institute actions or proceedings for legal or equitable remedies in the Circuit Court for Marion County or in the circuit court for the county to which the [commission's] order is directed or within which all or a portion of the applicable city is located to enforce compliance with the provisions of any order issued under this section or to restrain violations thereof. Such actions or proceedings may be instituted without the necessity of prior agency notice, hearing [and] or order on an alleged violation.

(8) As used in this section, "enforcement order" or "order" means an order issued under ORS 197.320 or section 3 of this 2024 Act as may be modified on appeal under subsection (2) of this section.

SECTION 65. ORS 183.471 is amended to read:

183.471. (1) When an agency issues a final order in a contested case, the agency shall maintain the final order in a digital format that:

(a) Identifies the final order by the date it was issued;

(b) Is suitable for indexing and searching; and

(c) Preserves the textual attributes of the document, including the manner in which the document is paginated and any boldfaced, italicized or underlined writing in the document.

(2) The Oregon State Bar may request that an agency provide the Oregon State Bar, or its designee, with electronic copies of final orders issued by the agency in contested cases. The request must be in writing. No later than 30 days after receiving the request, the agency, subject to ORS 192.338, 192.345 and 192.355, shall provide the Oregon State Bar, or its designee, with an electronic copy of all final orders identified in the request.

(3) Notwithstanding ORS 192.324, an agency may not charge a fee for the first two requests submitted under this section in a calendar year. For any subsequent request, an agency may impose a fee in accordance with ORS 192.324 to reimburse the agency for the actual costs of complying with the request.

(4) For purposes of this section, a final order entered in a contested case by an administrative law judge under ORS 183.625 (3) is a final order issued by the agency that authorized the administrative law judge to conduct the hearing.

(5) This section does not apply to final orders by default issued under ORS 183.417 (3) or to final orders issued in contested cases by:

(a) The Department of Revenue;

(b) The State Board of Parole and Post-Prison Supervision;

(c) The Department of Corrections;

(d) The Employment Relations Board;

- (e) The Public Utility Commission of Oregon;
- (f) The Oregon Health Authority;

(g) The Land Conservation and Development Commission, except for enforcement orders under section 3 of this 2024 Act;

(h) The Land Use Board of Appeals;

(i) The Division of Child Support of the Department of Justice;

(j) The Department of Transportation, if the final order relates to the suspension, revocation or cancellation of identification cards, vehicle registrations, vehicle titles or driving privileges or to the assessment of taxes or stipulated settlements in the regulation of vehicle related businesses;

(k) The Employment Department or the Employment Appeals Board, if the final order relates to benefits as defined in ORS 657.010;

(L) The Employment Department, if the final order relates to an assessment of unemployment tax for which a hearing was not held;

(m) The Employment Department, if the final order relates to:

(A) Benefits, as defined in ORS 657B.010;

(B) Employer and employee contributions under ORS 657B.150 for which a hearing was not held;

Enrolled Senate Bill 1537 (SB 1537-B)

(C) Employer-offered benefit plans approved under ORS 657B.210 or terminated under ORS 657B.220; or

(D) Employer assistance grants under ORS 657B.200; or

(n) The Department of Human Services, if the final order was not related to licensing or certification.

SECTION 66. ORS 455.770 is amended to read:

455.770. (1) In addition to any other authority and power granted to the Director of the Department of Consumer and Business Services under ORS 446.003 to 446.200, 446.225 to 446.285, 446.395 to 446.420, 479.510 to 479.945, 479.995 and 480.510 to 480.670 and this chapter and ORS chapters 447, 460 and 693 **and sections 1 to 5 of this 2024 Act**, with respect to municipalities, building officials and inspectors, if the director has reason to believe that there is a failure to enforce or a violation of any provision of the state building code or ORS 446.003 to 446.200, 446.225 to 446.285, 446.395 to 446.420, 479.510 to 479.945, 479.995 or 480.510 to 480.670 or this chapter or ORS chapter 447, 460 or 693 or any rule adopted under those statutes, the director may:

(a) Examine building code activities of the municipality;

(b) Take sworn testimony; and

(c) With the authorization of the Office of the Attorney General, subpoena persons and records to obtain testimony on official actions that were taken or omitted or to obtain documents otherwise subject to public inspection under ORS 192.311 to 192.478.

(2) The investigative authority authorized in subsection (1) of this section covers the violation or omission by a municipality related to enforcement of codes or administrative rules, certification of inspectors or financial transactions dealing with permit fees and surcharges under any of the following circumstances when:

(a) The duties are clearly established by law, rule or agreement;

(b) The duty involves procedures for which the means and methods are clearly established by law, rule or agreement; or

(c) The duty is described by clear performance standards.

(3) Prior to starting an investigation under subsection (1) of this section, the director shall notify the municipality in writing setting forth the allegation and the rules or statutes pertaining to the allegation and give the municipality 30 days to respond to the allegation. If the municipality does not satisfy the director's concerns, the director may then commence an investigation.

(4) If the Department of Consumer and Business Services or the director directs corrective action[, *the following shall be done*]:

(a) The corrective action [*shall*] **must** be in writing and served on the building official and the chief executive officers of all municipalities affected;

(b) The corrective action [*shall*] **must** identify the facts and law relied upon for the required action; and

(c) A reasonable time [shall] **must** be provided to the municipality for compliance.

(5) The director may revoke any authority of the municipality to administer any part of the state building code or ORS 446.003 to 446.200, 446.225 to 446.285, 446.395 to 446.420, 479.510 to 479.945, 479.995 or 480.510 to 480.670 or this chapter or ORS chapter 447, 460 or 693 or any rule adopted under those statutes if the director determines after a hearing conducted under ORS 183.413 to 183.497 that:

(a) All of the requirements of this section and ORS 455.775 and 455.895 were met; and

(b) The municipality did not comply with the corrective action required.

CAPTIONS

SECTION 67. The unit and section captions used in this 2024 Act are provided only for the convenience of the reader and do not become part of the statutory law of this state or express any legislative intent in the enactment of this 2024 Act.

Enrolled Senate Bill 1537 (SB 1537-B)

EFFECTIVE DATE

SECTION 68. This 2024 Act takes effect on the 91st day after the date on which the 2024 regular session of the Eighty-second Legislative Assembly adjourns sine die.

Passed by Senate February 29, 2024	Received by Governor:
Obadiah Rutledge, Secretary of Senate	Approved:
Rob Wagner, President of Senate	
Passed by House March 4, 2024	Tina Kotek, Governor
	Filed in Office of Secretary of State:
Dan Rayfield, Speaker of House	

LaVonne Griffin-Valade, Secretary of State

March 6, 2024 Revisions to NMC Chapter 14, Facilitating Construction of Needed Housing

(Unless otherwise specified, new language is shown in <u>double underline</u>, and text to be removed is depicted with strikethrough. Staff comments, in *italics*, are for context and are not a part of the revisions.

CHAPTER 14.01 PURPOSE, APPLICABILITY, AND DEFINITIONS**

14.01.020 Definitions

As used in this ordinance, the masculine includes the feminine and neuter, and the singular includes the plural. The following words and phrases, unless the context otherwise requires, shall mean:

Affordable Housing. Means residential property in which:

- A. Each unit on the property is made available to own or rent to families with incomes of 80 percent or less of the area median income as determined by the Oregon Housing Stability Council based on information from the United States Department of Housing and Urban Development; or
- B. The average of all<u>At least half of the</u> units on the property is are made available to own or rent to families with incomes of 60 percent or less of the area median income as determined by the Oregon Housing Stability Council based on information from the United States Department of Housing and Urban Development.

Affordability under either of the above metrics is enforceable, including as described in ORS 456.270 to 456.295, for a duration of no less than 30 years.

Staff: This change is being made for clarity, and it aligns with a change the Planning Commission recommended at its November 13, 2023 meeting to the same definition contained in NMC Chapter 3.20, relating to the Affordable Housing Construction Excise Tax.

<u>Ministerial Action</u>. A decision that does not require interpretation or the exercise of policy or legal judgment in evaluating approval standards. The review of a ministerial action requires no notice to any party other than the applicant and agencies that the Community Development Director, or designee, determines may be affected by the decision. A ministerial action does not result in a land use decision, as defined in ORS 197.015(10).

Staff: No change. Definition for ministerial action is listed because it relates to proposed changes to NMC Chapter 14.52.

CHAPTER 14.03 ZONING DISTRICTS

14.03.060 Commercial and Industrial Districts.

The uses allowed within each commercial and industrial zoning district are classified into use categories on the basis of common functional, product, or physical characteristics.

E. Institutional and Civic Use Categories

3. Community Services

- a. Characteristics. Public, non-profit or charitable organizations that provide local service to people of the community. Generally, they provide the service on-site or have employees at the site on a regular basis. Services are ongoing, not just for special events. Community centers or facilities that have membership provisions are open to the general public to join. Uses may include shelter or housing for periods of less than one month when operated by a public or non-profit agency, including transitional housing pursuant to ORS 197.746, or emergency shelters pursuant to ORS 197.782. Uses may also provide special counseling, education, or training of a public, nonprofit or charitable nature.
- b. Examples. Examples include libraries, museums, senior centers, community centers, publicly owned

swimming pools, youth club facilities, hospices, police stations, religious institutions/places of worship, fire and ambulance stations, drug and alcohol centers, social service facilities, mass shelters or short term housing when operated by a public or non-profit agency, soup kitchens, and surplus food distribution centers.

- c. Exceptions.
 - i. Private lodges, clubs, and private commercial athletic or health clubs are classified as Entertainment and Recreation. Commercial museums (such as a wax museum) are in Retail Sales and Service.

Staff: This change provides for transitional housing as a "community service" use when operated by a public or non-profit entity as defined in ORS 197.746. Tenancy is as currently listed, which is for a period of time that is less than one month. Attached is a copy of the statute. This amendment adds an additional housing option in commercial and industrial zoned areas and addresses a code barrier issue listed on page 34 of the Housing Production Strategy (HPS).

14.03.070 Commercial and Industrial Uses.

The following list sets forth the uses allowed within the commercial and industrial land use categories.

"P" = Permitted uses.

"C" = Conditional uses; allowed only after the issuance of a conditional use permit.

		C-1	C-2 ¹	C-3	I-1	I-2	I-3
1.	Office	Р	Х	Р	Р	Р	Х
2.	Retails Sales and Service						
	a. Sales-oriented, general retail	Р	Р	Р	Р	Р	С
	b. Sales-oriented, bulk retail	С	Х	Р	Р	Р	С
	c. Personal Services	Р	С	Р	Р	С	Х

"X" = Not allowed.

March 6, 2024 Revisions to NMC Chapter 14, Facilitating Construction of Needed Housing

	d. Entertainment	Р	P ²	Р	Р	С	Х
	e. Repair-oriented	Р	х	Р	Р	Р	х
3.	Major Event Entertainment	С	С	Р	Р	С	х
4.	Vehicle Repair	С	х	Р	Р	Р	х
5.	Self-Service Storage ⁶	х	х	Р	Р	Р	х
6.	Parking Facility	Р	Р	Р	Р	Р	Р
7.	Contractors and Industrial Service ⁶	х	х	Р	Р	Р	Р
8.	Manufacturing and Production						
	a. Light Manufacturing	Х	Х	C	Р	Р	Р
	b. Heavy Manufacturing	Х	Х	Х	Х	С	Р
9.	Warehouse, Freight Movement, & Distribution	х	Х	Р	Р	Р	Р
10.	Wholesale Sales	Х	X	Р	Р	Р	Р
11.	Waste and Recycling Related	С	С	C	С	С	С
12.	Basic Utilities ³	Р	Р	Р	Р	Р	Р
13.	Utility Corridors	С	С	С	С	С	С
14.	Community Service 7.8	Р	С	Р	Р	С	Х
15.	Family Child Care Home	Р	Р	Р	Х	Х	Х
16.	Child Care Center	Р	Р	Р	Р	Р	Х
17.	Educational Institutions						
	a. Elementary & Secondary Schools	С	С	С	Х	Х	х
	b. College & Universities	Р	X	Р	Х	Х	х
	c. Trade/Vocational Schools/Other	Р	X	Р	Р	Р	Р
18.	Hospitals	С	C	С	Х	Х	х
19.	Courts, Jails, and Detention Facilities	х	×	Р	С	Х	х
20.	Mining						
	a. Sand & Gravel	х	Х	Х	Х	С	Р
	b. Crushed Rock	Х	Х	Х	Х	Х	Р
	c. Non-Metallic Minerals	Х	х	Х	Х	С	Р
	d. All Others	Х	Х	Х	Х	Х	Х
21.	Communication Facilities ⁴	Р	Х	Р	Р	Р	Р
22.	Residences on Floors Other than Street Grade	Р	Р	Р	Х	Х	Х
23.	Affordable Housing ⁵	Р	Р	Р	Р	Х	Х
24.	Transportation Facilities	Р	Р	Р	Р	Р	Р

^{1.} Any new or expanded outright permitted commercial use in the C-2 zone district that exceeds 2,000 square feet of gross floor area. New or expanded uses in excess of 2,000 square feet of gross floor area may be permitted in accordance with the provisions of Chapter 14.34, Conditional Uses. Residential uses within the C-2 zone are subject to special zoning standards as set forth in Section 14.30.100.

^{2.} Recreational Vehicle Parks are prohibited on C-2 zoned property within the Historic Nye Beach Design Review District.

^{3.} Small wireless facilities shall be subject to design standards as adopted by City Council resolution.

^{4.} Communication facilities located on historic buildings or sites, as defined in Section 14.23, shall be subject to conditional use review for compliance with criteria outlined in Sections 14.23 and 14.34.

^{5.} Permitted as outlined in Chapter 14.15 or, in the case of hotels/motels, the units may be converted to affordable housing provided they are outside of the Tsunami Hazard Overlay Zone defined in NMC Chapter 14.50.

^{6.} Self-service storage use; salvage or wrecking of heavy machinery, metal and building materials; towing and vehicle storage; and auto and truck salvage and wrecking are prohibited within the South Beach Transportation Overlay Zone, as defined in Section 14.43.020.

^{7.} Subject to the requirements of ORS 197.782. An emergency shelter proposed within a C-2 or I-2 zone district shall be subject to a public hearing before the Newport City Council.

8. Transitional housing as defined in ORS 197.746 must be operated by a public or non-profit entity, with residential tenancy limited to a period of time that is not more than 30 days.

Staff: This is a companion change to the one above, pointing out that transitional housing is allowed, subject to limitations. Reference to "month" changed to not more than 30 days to be more precise (per public comment from Cheryl Connell, dated 2/22/24.

CHAPTER 14.06 MANUFACTURED DWELLINGS, PREFABRICATED STRUCTURES, SMALL HOMES AND RECREATIONAL VEHICLES

14.06.010 Purpose

The purpose of this section is to provide criteria for the placement of manufactured dwellings and recreational vehicles within the City of Newport. It is also the purpose of this section to provide for dwelling units other than site-built structures.

14.06.060 Recreational Vehicle Parks

Recreational vehicle parks are allowed conditionally in an R-4 or I-2 zone district, and conditionally if publicly owned in the P-1 and P-2 zoning districts (excluding those P-1 properties within the Historic Nye Beach Design Review District), subject to subsections A through D below and in accordance with <u>Section 14.52</u>, Procedural Requirements. Recreational vehicle parks are allowed outright in C-1, C-2, C-3, and I-1 zoning districts (excluding those C-2 properties within the Historic Nye Beach Design Review District), subject to the subsections A through D as follows:

A. <u>A building permit(s) shall be obtained demonstrating that</u> <u>the recreational vehicle park</u>. <u>The park</u> complies with the standards contained in <u>state statutes andChapter 918</u>, <u>Division 650 of</u> the Oregon Administrative Rules.

Staff: The existing language is vague. Staff confirmed with Richard Baumann, the Oregon Building Codes Division Recreational Parks and Camps Specialist, that provisions relevant to RV Park construction are all contained in OAR Chapter 918, Division 650. This division of the OARs is adopted by reference in the building codes chapter of the Newport Municipal Code (Chapter 11.05).

B. The developer of the park obtains a permit from the state obtains verification from Lincoln County Environmental Health that the recreational vehicle park satisfies applicable Oregon Health Authority Rules.

Staff: The existing language is no longer needed because review of recreational vehicle park projects for compliance with state laws has been delegated to local governments. The City of Newport, through its building services program, evaluates projects for compliance with construction standards listed in OAR Chapter 918, Division 650. The other local government that is involved is Lincoln County Environmental Health. They are responsible for ensuring the project complies with Oregon Health Authority Ruless listed in OAR Chapter 333, Division 31. Those rules are focused on safety and sanitation, as opposed to construction. This provision of the City's Municipal Code is being amended to point out to a prospective park developer that they will need to coordinate with Lincoln County Environmental Health.

- C. The developer provides a <u>map-plan</u> of the <u>proposed</u> park to the City Building Officialthat contains the following.
 - 1. A cover sheet that includes:
 - a. The name of the recreation park and a vicinity map identifying its location;
 - b. The name of the owner;
 - c. The name of the operator;
 - <u>d. The name of the person who prepared or submitted</u> <u>the plans; and</u>
 - e. A key identifying the symbols used on the plan.
 - 2. The plot plan (on a separate sheet) that includes:
 - a. Proposed and existing construction; and
 - b. A scale drawing of the general layout of the entire recreation park showing property survey monuments in the area of work and distances from park boundaries to public utilities located outside the park (indicated by arrows without reference to scale).
 - c. For work that involves an addition to, or a remodeling of, an existing recreation park, the plot plan must show the facilities related to the addition and/or the facilities to be remodeled.
 - d. The following features must be clearly shown and identified on the plot plan:
 - i. The footprint of permanent buildings, including dwellings, mobile homes, washrooms, recreation buildings, and similar structures;
 - ii. Any fixed facilities that are to be constructed in each space, such as tables, fire pits, or patios;

- iii. Property line boundaries and survey monuments in the area of work;
- iv. The location and designation of each space by number, letter or name; and
- v. Plans for combination parks must also show the portions of the park that are dedicated to each activity (e.g. camp ground, organizational camp, mobile home park, picnic park, recreational vehicle park, etc.).
- <u>3. Park utility systems must be clearly shown and identified on a separate sheet that contains the following information:</u>
 - a. Location of space sewer connections, space water connections and service electrical outlets;
 - b. The location of the public water and wastewater lines from which service is to be obtained, including the location and size of the water meter;
 - c. The location, type and size of private water and wastewater lateral lines that are to be constructed internal to the park;
 - d. Street layout and connections to public street(s);
 - Disposal systems, such as septic tanks and drain fields, recreational vehicle dump stations, gray water waste disposal sumps, washdown facilities, sand filters, and sewer connections;
 - f. Fire protection facilities, such as fire hydrants, fire lines, tanks and reservoirs, hose boxes and apparatus storage structures;
 - g. The location of trash enclosures and receptacles; and
 - h. Placement of electrical transformers, electrical lines, gas lines, and Liquid Petroleum Gas (LPG) tank placement within the park.

4. Existing and finished grade topography for portions of the property where the park is to be located, if existing grades exceed five percent.

Staff: The above list replicates plan requirements listed in OAR 918-650-0035. The language has been adjusted for clarity, and it has been streamlined somewhat since this chapter of the Municipal Code applies only to RV parks.

- D. The park complies with the following provisions (in case of overlap with a state requirement, the more restrictive of the two requirements shall apply):
 - The space provided for each recreational vehicle shall not be less than 600 400 square feet, exclusive of any space used for common areas (such as roadways, general use structures, walkways, parking spaces for vehicles other than recreational vehicles, and landscaped areas). The number of recreational vehicles shall be limited to a maximum of 22 per gross acre.

Staff: OAR Chapter 918, Division 650 provides some flexibility on sizing spaces as it covers camps in addition to recreational; vehicle parks. The definition for RV's limits them to a maximum of 400 sq. ft. gross floor area in setup mode. At its 1/8/24 work session, the Planning Commission elected to reduce the minimum area requirement for a recreational vehicle space to 400 sq. ft. The Commission reviewed the existing density limit, and confirmed that it is reasonable, being roughly equivalent to high density multi-family residential construction in the city (e.g. Wyndhaven Ridge).

2. One-way roadways shall be a minimum of 12-feet in width and two-way Roadways roadways shall not be less than 30-20 feet in width __iff_parking is permitted on the margin of the roadway, then the parking area must be a minimum of 10-feet in width. or less than 20 feet in width if parking is not permitted on the edge of the roadway, they shall be paved with asphalt, concrete, or similar impervious surface and designed to permit easy access to each recreation vehicle space. Roadways must be designed such that they are capable of supporting the imposed load of fire apparatus weighing up to 75,000 pounds, and they

may be surfaced with asphalt, concrete, crushed rock, gravel or other similar materials.

Staff: The above language has been revised to align with the one-way drive isle width limitation set out in NMC 14.46.030(P). As for the overall width of the roadway and parking areas, the code has been amended to comply with the OARs, which are stricter than the City's existing code. At its 1/8/24 work session, the Planning Commission expressed a willingness to allow gravel roads, so that option has been added. Engineering load requirements, draw from Appendix D to the 2019 Oregon Fire Code.

- 3. A space provided for a recreational vehicle shall be covered with crushed gravel or paved with asphalt, concrete, or similar material and be designed to provide run-off of surface water. The part of the space which is not occupied by the recreational vehicle, not intended as an access way to the recreation vehicle or part of an outdoor patio, need not be paved or covered with gravel provided the area is landscaped or otherwise treated to prevent dust or mud.
- 4. A recreational vehicle space shall be provided with piped potable water and sewage disposal service. A recreational vehicle staying in the park shall be connected to the water and sewage service provided by the park if the vehicle has equipment needing such service.
- 5. A recreational vehicle space shall be provided with electrical service.
- 6. Trash Solid waste, recycling, and compostable receptacles shall adhere to the enclosure and access requirements set forth in NMC 14.11.060(B) and (C), unless an alternative approach is approved, in writing, by the solid waste and recycling service provider. for the disposal of solid waste materials Receptacles shall be provided in convenient locations for the use of guests of the park and located in such number and be of such capacity that there is no uncovered accumulation of trash at any time.must have tight-fitting lids, covers or closable tops, and be constructed out of durable, rust-resistant, water tight, rodent-proof and washable material. Receptacles are to be provided at

a minimum rate of one 30-gallon container for each four recreational vehicle parking spaces and be located within 300 feet of each recreational vehicle parking space. If the solid waste and recycling service provider indicates, in writing, that larger receptacles and/or tighter spacing is needed, then their recommendation shall be followed.

Staff: At its 1/8/24 meeting, the Commission asked if the code section could be amended to incorporate the solid waste and enclosure access requirements that the City added to NMC 14.11.060, and that change has been made. The City's discretionary language regarding the placement and sizing of receptacles has also been replaced with specific standards listed in the OARs. Language deferring to the solid waste and recycling provider in terms of the number and size of the required receptacles was added, at the Commission's request, following the 2/26/24 hearing.

- 7. The total number of off-street parking spaces in the park shall be provided in conformance with <u>Section</u> <u>14.14.030</u>. Parking spaces shall be covered with crushed gravel or paved with asphalt, concrete, or similar material.
- 8. The park shall provide toilets, lavatories, and showers for each sex in the following ratios: For each 15 recreational vehicle spaces, or any fraction thereof, one toilet (up to 1/3 of the toilets may be urinals), one lavatory, and one shower for men; and one toilet, one lavatory, and one shower for womenaccordance with Table 14.06.060-A. The toilets and showers shall afford privacy, and the showers shall be provided with private dressing rooms. Facilities for each sex shall be located in separate buildings, or, if in the same building, shall be separated by a soundproof wall.

Table 14.06.060-A

Parking Spaces	Number	<u>of Toilets</u>	Number of S	<u>Sinks¹</u>
	Men's ²	Women's	Men's	Women's
<u>1-15</u>	<u>1</u>	<u>1</u>	<u>1</u>	<u>1</u>
<u>16-30</u>	1	2	<u>1</u>	2

	<u> 31 – 60</u>	2	3	<u>2</u>	3
(<u>61 - 100³</u>	<u>3</u>	<u>4</u>	3	<u>4</u>

<u>1</u> One additional sink must be provided for each two toilets when more than six toilets are required.

2. Urinals may be acceptable for not more than 1/3 of the required toilets.

<u>3. Recreational parks with more than 100 parking spaces shall</u> provide one additional toilet per sex for each additional 30 spaces or fraction thereof.

Staff: At its 1/8/24 work session, the Planning Commission requested that Table 3-RV be incorporated into the code in lieu of the text explanation. That has been accomplished. The City Comprehensive Plan requires they connect to sewer service if it is within 250-feet of the site. This may be more expensive then vault toilets or privies, but is more sanitary and less likely to create odor issues.

- 9. The park shall provide one utility building or room containing one clothes washing machine, and one clothes drying machine for each ten recreational vehicle spaces, or any fraction thereof.
- 10. Building spaces required by Subsection 9-8 and 10-9 of this section shall be lighted, at all times of the night and day, shall be ventilated, and otherwise designed in accordance with the requirements of the Oregon Structural Specialty Code.shall be provided with heating facilities which shall maintain a room temperature of at least 62°F, shall have floors of waterproof material, shall have sanitary ceilings, floor and wall surfaces, and shall be provided with adequate floor drains to permit easy cleaning.

Staff: Per the Commission's request at its 1/8/24 meeting, this section has been amended to cross-reference to the building code.

11. Except for the access roadway into the park, the <u>a</u> park that is located within or adjacent to a residentially <u>zoned area</u> shall be screened on all sides by a sightobscuring hedge or fence not less than six feet in height

unless modified through either thea conditional use permit process as provided in NMC Chapter 14.34 (if a conditional use permit is required for the RV park) or other applicable land usean adjustment or variance procedure outlined in NMC Chapter 14.33. Reasons to modify the hedge or fence buffer required by this section may include, but are not limited to, the location of the RV park is such that adequate other screening or buffering is provided to adjacent properties (such as the presence of a grove or stand of trees), the location of the RV park within a larger park or development that does not require screening or has its own screening, or screening is not needed for portions not adjacent to other properties (such as when the RV park fronts a body of water). Any Modifications modifications to the hedge or fence requirement of this subsection shall not act to modify the requirement for a solid wall orshould factor in any applicable screening and setback requirements fence that may otherwise be required under Section 14.18.020 (Adjacent Yard Buffer) for property non-residentially zoned abutting а residentially zoned property.

Staff: At its 1/8/24 meeting, the Commission asked that the site obscuring hedge or fence requirement be limited to parks located within or adjacent to in residential zoned areas. -The language has also been amended to clarify processes for adjusting the screening requirements.

12. Except for vehicles, there shall be no outside storage of materials or equipment belonging to the park or to any guest in the park.

Staff: At its 1/8/24 meeting, the Commission supported deleting this provision. The City's nuisance code requires that materials stored outside be organized in a neat and tidy manner or that they be screened from view from rights-of-way and adjacent properties.

13. Evidence shall be provided that the park will be eligible for a certificate of sanitation as required by state law.

Staff: This is legacy language that was relevant when the State of Oregon handled RV Park permitting. It is being deleted because it is no longer applicable. Adequacy of sanitation services is evaluated at plan review and confirmed through the building inspection process.

12. Each space within a recreational vehicle park shall be provided a minimum of 50 square feet of outdoor area landscaped or improved for recreational purposes as provided in NMC 14.11.020.

Staff: This cross-reference has been added for clarity and to ensure that the requirement is addressed as part of the review (since it is housed in a different part of the code).

CHAPTER 14.11 REQUIRED YARD, SETBACKS, AND SOLID WASTE/RECYCLABLE MATERIALS STORAGE AND ACCESS REQUIREMENTS

14.11.020 Required Recreation Areas

All multi-family dwellings, hotels, motels, manufactured dwelling parks, trailer parks, and recreational vehicle parks shall provide for each unit/space a minimum of 50 square feet of enclosed outdoor area landscaped or improved for recreation purposes exclusive of required yards such as a patio, deck, or terrace. This landscaping requirement can be combined into a single active or passive recreational area accessible to all occupants of the property.

Staff: This change eliminates the requirement that the area be enclosed, as that typically requires fencing which is expensive. Further, requiring the areas be enclosed is not value additive. The City has interpreted the existing language as allowing the recreational space to be combined for multifamily projects, and the added language memorializes that interpretation.

14.11.030 Garage Setback

The entrance to a garage or carport shall <u>adhere to the</u> <u>required setbacks listed in NMC 14.13.020, Table A, and</u> be set back at least 20 feet from the access street for all residential structures. <u>Within rights-of-way, the boundary of</u> the access street is the curb line or, where curbs are absent, the edge of the asphalt or other boundary of the travel surface.

Staff: This change aligns with how the standard is applied, and provides flexibility for siting housing on small properties. The drawback is that driveways can be rendered substandard if the right-of-way is fully developed in the future. Changed "Within underdeveloped rights-of-way" to "Within rights-ofway" at the request of the Commission during its 12/11/23 work session. At a 3/4/24 work session, the Council asked for clarity on how the garage setback works with the building setbacks. Both apply, and that clarification has been made to the code.

CHAPTER 14.13 DENSITY LIMITATIONS

14.13.010 Density Limitations

A residential building structure or portion thereof hereafter erected shall not exceed the maximum living unit density listed in Table A, as hereinafter set forth, for the zone indicated, except in the case of a lot having less than is required and of record prior to December 5, 1966, which may be occupied by a single-family dwelling unit, providing other requirements of this ordinance are complied with, except to the extent that a higher density may specifically be allowed by any term or provision of this Ordinance.

(BY THIS REFERENCE, THERE IS INCLUDED HEREIN AND MADE A PART HEREOF, A TABLE OF DENSITY AND OTHER REQUIREMENTS, DESIGNATED "TABLE A".)

NMC 14.13.020

Table "A"

			Required Setbacks	3, 7				Density (Land
						Lot	Max.	Area
Zone	Min. Lot	Min.				Coverage	Building	Required Per
District	Area (sf)	Width	Front/2 nd Front ¹	Side	Rear	(%)	Height	Unit (sf))
R-1	7,500 sf	65-ft	15-ft / 15-ft or	5-ft &	15-ft	54 %	30-ft	SFD - 7,500
			20-ft / 10-ft	8-ft				Sf ²
								Duplex -
								3,750 sf ²
R-2	5,000 sf ³	50-ft	15-ft / 15-ft or	5-ft	10-ft	57%	30-ft	SFD – 5,000
			20-ft / 10-ft					Sf ²
								Duplex -

								$2 = 500 = 5^{2}$
								2,500 sf ²
								Townhouse -
								2,500 sf ³
R-3	5,000 sf ³	50-ft	15-ft / 15-ft or	5-ft	10-ft	60%	35-ft <u>or</u>	1,250 sf ³
			20-ft / 10-ft				<u>40-ft </u> 9	
R-4 ⁴	5,000 sf ³	50-ft	15-ft / 15-ft or	5-ft	10-ft	64%	35-ft <u>or</u>	1,250 sf ^{3, 5}
			20-ft / 10-ft				40-ft 9	
C-1	5,000 sf	0	0 or 15-ft from US	0	0	85-90% ⁶	50-ft ⁶	n/a
	-		101 ⁸					
C-2 ⁴	5,000 sf	0	0 or 15-ft from US	0	0	85-90% 6	50-ft 6	n/a
	-,	-	101 ⁸		-			
C-3	5,000 sf	0	0 or 15-ft from US	0	0	85-90% 6	50-ft ⁶	n/a
			101 ⁸					
1-1	5,000 sf	0	15-ft from US 101	0	0	85-90% 6	50-ft ⁶	n/a
I-2	20,000 sf	0	15-ft from US 101	0	0	85-90% 6	50-ft 6	n/a
1-3	5 acres	0	15-ft from US 101	0	0	85-90% ⁶	50-ft 6	n/a
W-1	0	0	0	0	0	85-90% 6	40-ft 6	n/a
W-2	0	0	0	0	0	85-90% 6	35-ft 6	n/a
MU-1 to	0	0	0	0	0	100%	40-ft 6	n/a
MU-10								
Mgmt.								
Units								
P-1	0	0	0	0	0	100%	50-ft	n/a
P-2	0	0	0	0	0	100%	35-ft	n/a
P-3	0	0	0	0	0	100%	30-ft	n/a

¹ Front and second front yards shall equal a combined total of 30feet. Garages and carports shall be setback at least 20-feet from the access street for all residential structures.

² Density limitations apply where there is construction of more than one single-family dwelling (SFD) or duplex on a lot or parcel.

³ Density limitations for townhouses and cottage clusters is the minimum area required per townhouse or cottage cluster unit; whereas, minimum lot area, minimum lot width, and setbacks, apply to the perimeter of the lot, parcel, or tract dedicated to the townhouse or cottage cluster project.

⁴ Special Zoning Standards apply to R-4 and C-2 zoned property within the Historic Nye Beach design Review District as outlined in NMC 14.30.100.

⁵ Density of hotels, motels, and non-residential units shall be one unit for every 750 sf of land area.

⁶ Height limitations, setbacks, and lot coverage requirements for property adjacent to residential zones are subject to the height and yard buffer requirements of NMC Section 14.18.

⁷ Front and 2nd front setbacks for a townhouse project or cottage cluster project shall be 10-feet except that garages and carports shall be setback a distance of 20-feet.

⁸ The 15-foot setback from US 101 applies only to land situated south of the Yaquina Bay Bridge.

^{9.} The 40-ft height allowance is limited to multi-family uses with pitched roof construction, where the predominate roof pitch is <u>4:12 or steeper.</u>

Staff: This amendment addresses the concern outlined in the HPS that multi-family construction with pitched roofs cannot achieve three full floors of units with a 35-ft maximum building height. Wyndhaven Ridge Phase II is an example, where a 10% adjustment was needed in order for three-story apartment buildings to be constructed (File No. 1-ADJ-22). The roof pitch in that case was 5:12. Setting a roof pitch minimum is reasonable, since one of the purposes behind a building height limit is to ensure neighboring properties have reasonable solar access. Pitched roof construction has less of an impact in that regard as opposed to a building with a flat roof. Further, buildings with a lower roof pitch, or none at all, should be able to achieve three floors of dwelling units with a 35-foot building height limit. Revised roof pitch to 4:12 per the Commission's request at its 12/11/23 work session.

CHAPTER 14.14 PARKING AND LOADING REQUIREMENTS

14.14.010 Purpose

The purpose of this section is to establish off-street parking and loading requirements, access standards, development standards for off-street parking lots, and to formulate special parking areas for specific areas of the City of Newport. It is also the purpose of this section to implement the Comprehensive Plan, enhance property values, and preserve the health, safety, and welfare of citizens of the City of Newport.

14.14.030 Number of Parking Spaces Required

A. Off-street parking shall be provided and maintained as set forth in this section. Such off-street parking spaces shall be provided prior to issuance of a final building inspection, certificate of occupancy for a building, or occupancy, whichever occurs first. For any expansion, reconstruction, or change of use, the entire development shall satisfy the requirements of Section 14.14.050, Accessible Parking. Otherwise, for building expansions the additional required parking and access improvements shall be based on the expansion only and for reconstruction or change of type of use, credit shall be given to the old use so that the required parking shall be based on the increase of the new use. Any use requiring any fraction of a space shall provide the entire space. In the case of mixed uses such as a restaurant or gift shop in a hotel, the total requirement shall be the sum of the requirements for the uses computed separately. Required parking shall be available for the parking of operable automobiles of residents, customers, or employees, and shall not be used for the storage of vehicles or materials or for the sale of merchandise. A site plan, drawn to scale, shall accompany a request for a land use or building permit. Such plan shall demonstrate how the parking requirements required by this section are met.

Parking shall be required at the following rate. All calculations shall be based on gross floor area unless otherwise stated.

1.	General Office	1 space/600 sf
2.	Post Office	1 space/250 sf
3.	General Retail (e.g. shopping centers, apparel	1 space/300 sf
	stores, discount stores, grocery stores, video	
	arcade, etc.)	
4.	Bulk Retail (e.g. hardware, garden center, car	1 space/600 sf
	sales, tire stores, wholesale market, furniture	
	stores, etc.)	
5.	Building Materials and Lumber Store	1 space/1,000 sf
6.	Nursery – Wholesale	1 space/2,000 sf
	Building	1 space/1,000 sf
7.	Eating and Drinking Establishments	1 space/150 sf
8.	Service Station	1 space/pump
9.	Service Station with Convenience Store	1 space/pump + 1 space/ 200 sf
		of store space
10.	Car Wash	1 space/washing module + 2
		spaces
11.	Bank	1 space/300 sf

12.	Watersport/Marine Terminal	20 spaces/berth
13.	General Aviation Airport	1 space/hangar + 1 space/300 sf
		of terminal
14.	Truck Terminal	1 space/berth
15.	Industrial	1.5 spaces/1000 sf
16.	Industrial Park	1.5 spaces/5,000 sf
17.	Warehouse	1 space/2,000 sf
18.	Mini-Warehouse	1 space/10 storage units
19.	Single-Family Detached Residence	2 spaces/dwelling
20.	Duplex	1 space/dwelling
21.	Apartment	1 space/unit for first four units +
		1.5 spaces/unit for each
		Additional unit
22.	Condominium (Residential)	1.5 spaces/unit
23.	Townhouse	1.5 spaces/unit
24.	Cottage Cluster	1 space/unit
25.	Elderly Housing Project	0.8 space/unit if over 16 dwelling
		units
<u>26.</u>	Boarding House/Single Room Occupancy	0.5 spaces/guest room or unit
26<u>27</u>.	Congregate Care/Nursing Home	1 space/1,000 sq. ft.
27<u>28</u>.	Hotel/Motel	1 space/room +
		1 space for the manager (if the
		hotel/motel contains other uses,
		the other uses
		Shall be calculated separately
28<u>29</u>.	Park	2 spaces/acre
29<u>30</u>.	Athletic Field	20 spaces/acre
30<u>31</u>.	Recreational Vehicle Park	1 space/RV space +
		1 space/10 RV spaces
31<u>32</u>.	Marina	1 space/5 slips or berths
32<u>33</u>.	Golf Course	4 spaces/hole
33<u>34</u>.	Theater	1 space/4 seats
34<u>35</u>.	Bowling alley	4 spaces/alley
35<u>36</u>.	Elementary/Middle School	1.6 spaces/classroom
36<u>37</u>.	High School	4.5 spaces/classroom
37<u>38</u>.	Community College	10 spaces/classroom
38<u>39</u>.	Religious/Fraternal Organization	1 space/4 seats in the main
		auditorium
39<u>40</u>.	Day Care Facility	1 space/4 persons of license
		occupancy
<u>4041</u> .	Hospital	1 space/bed
<u>4142</u> .	Assembly Occupancy	1 space/8 occupants
		(based on 1 occupant/15 sf of

	exposition/meeting/assembly
	room conference use not
	elsewhere specified

Staff: With Ordinance No. 2216, the City implemented land use related mandates from the 2023 Oregon Legislative Session. This included adding Single Room Occupancy (SRO) uses in all residential zones. That set of amendments did not include a set of minimum parking requirements. This revision creates a minimum off-street parking requirement for SRO projects. It is in line with standards from other jurisdictions (see attached Eugene, Medford, and Salt Lake examples). The City allows Boarding Houses, which are effectively the short-term tenancy equivalent of SROs, but never established a minimum parking standard for them. Since the uses are so similar, this change will apply to them as well. This change was added by staff following the 1/8/24 Commission work session.

- B. On-Street Credit. A dwelling unit on property zoned for residential use, located outside of special parking areas as defined in NMC 14.14.100, shall be allowed an on-street parking credit that reduces the required number of offstreet parking spaces by one off-street parking space for every one on-street parking space abutting the property subject to the following limitations:
 - 1. On-street parking is available on both sides of the street adjacent to the property; and
 - 2. The dwelling unit is not a short-term rental; and
 - 3. Each on-street parking space is 22-ft long by 8-ft wide and parallel to the edge of the street, unless an alternate configuration has been approved and marked by the City of Newport; and
 - 4. Each on-street parking space to be credited must be completely abutting, and on the same side of the street, as the subject property. Only whole spaces qualify for the on-street parking credit; and
 - 5. On-street parking spaces will not obstruct a clear vision area required pursuant to Section 14.17; and
 - 6. On-street parking spaces credited for a specific use may not be used exclusively by that use, but shall be available for general public use at all times. No signs or actions limiting general public use of on-street parking spaces are allowed except as authorized by the City of Newport.

Staff: This is the final draft of on-street parking credit language that the Planning Commission considered in 2021, but elected not to implement at that time. It was part of a package of code amendments to address HB 2001 requirements. As noted in the HPS (pg. 34), the requirement that off-street parking be constructed with new residential development contributes to the higher housing costs. This would allow a credit only where there is capacity to accommodate parking demand along a public street. It would not be an option along narrow roads where parking areas do not exist or are limited to one side of the street.

The Oregon Legislature has taken up an amended version of HB 3414, which narrowly failed during the 2023 session. It is SB 1537, and the bill, if passed, would require city's set aside off-street parking requirements if requested by an applicant. The bill sponsors frame it as an "adjustment." The proposed amendment is an alternative to the SB 1537 approach, allowing the City to frame circumstances where relief from offstreet parking standards is appropriate.

The location where parking can occur within the right-of-way was clarified in response to feedback from the Commission at the 12/11/23 work session. The above provisions align with Chapter 6.15, Parking in Rights-of-Way, which provides;

"6.15.005(A) Method of Parking. Parking is permitted only parallel with the edge of the street, headed in the direction of lawful traffic movement, except where the street is marked or signed for angle parking. Where parking spaces are marked, vehicles shall be parked within the marked spaces. Parking in angled spaces shall be with the front head-in to the curb, except that vehicles delivering or picking up goods may be backed in. Where curbs exist the wheels of a parallel-parked vehicle shall be within 12 inches of the curb, and the front of an angle-parked car shall be within 6 inches of the curb."

CHAPTER 14.33 ADJUSTMENTS AND VARIANCES

14.33.010 Purpose

The purpose of this section is to provide flexibility to numerical development standards in recognition of the wide variation in property size, configuration, and topography within the City of Newport and to allow reasonable and economically practical development of a property.

14.33.020 General Provisions

- A. Application for an Adjustment or Variance from a numerical standard including, but not limited to, size, height, or setback distance may be processed and authorized under a Type I or Type III decision-making procedure as provided by <u>Section 14.52</u>, Procedural Requirements, in addition to the provisions of this section.
- B. No Adjustment or Variance from a numerical standard shall be allowed that would result in a use that is not allowed in the zoning district in which the property is located, or to increase densities in any residential zone.
- C. In granting an Adjustment or Variance, the approval authority may attach conditions to the decision to mitigate adverse impacts which might result from the approval.

Staff: This amendment would open the door to minimum lot size adjustments that would allow land divisions resulting in lots or parcels that fall short of the minimum lot size. This could create additional residential development opportunities, particularly in infill areas.

14.33.030 Approval Authority

Upon receipt of an application, the Community Development Director or designate shall determine if the request is to be processed as an Adjustment or as a Variance based on the standards established in this subsection. There shall be no appeal of the Director's determination as to the type of application and decision-making process, but the issue may be raised in any appeal from the final decision on the application.

- A. A deviation less than or equal to 10% of a numerical standard shall be granted if the Community Development Director determines that it will allow one or more dwelling units than would otherwise be achievable through strict adherence to the numerical standard. The granting of such deviation shall be a ministerial action. This subsection does not apply to building height limitations, where the maximum height allowance is set at or above 40-feet.
- A-<u>B</u> Other deviations of less than or equal to 10% of a numerical standard shall satisfy criteria for an Adjustment as determined by the Community Development Director using a Type I decision-making procedure.

- BC. A deviation of greater than 10%, but less than or equal to 40%, of a numerical standard shall satisfy criteria for an Adjustment as determined by the Planning Commission using a Type III decision-making procedure.
- CD. Deviations of greater than 40% from a numerical standard shall satisfy criteria for a Variance as determined by the Planning Commission using a Type III decision-making procedure.

Staff: This change is an alternative way of addressing the challenge that three story multi-family projects have with a 35-foot height limit. It would allow staff to authorize adjustments to dimensional standards (up to 10%) in a ministerial fashion if the change results in additional dwelling units. The Wyndhaven Ridge Phase II example, where they needed 38.5 feet of building height, would have benefitted from this change.

Like the parking example, this code change would also get ahead of the new version of HB 3414, which is seeking to mandate that local governments provide small adjustments of this nature when requested by a housing developer.

The language was reworked, at the Planning Commission's request, to clarify that it is the Community Development Director that determines whether or not the change will allow additional dwelling units. That discussion occurred at the 12/11/23 work session. The Commission also inquired about options if the Director finds the change will not result in additional units. If that occurs, then the applicant would have the option of pursuing the deviation under Subsection (B) which involves an appealable land use decision.

At a 3/4/24 work session, Council members expressed a concern about the potential aggregate impact of the 40-ft height allowance for multi-family and this 10 percent ministerial adjustment. The chance that a multi-family housing developer would seek up to a 10% adjustment to the 40-foot height limit to get an additional fourth floor is slim, but possible, and I have added language (highlighted) to preclude it through a ministerial act if that is a concern. It is a cost factor, as four floor apartments trigger the need for a Secondary access (OSSC Table 504.3) and the fire sprinkler system has to be upgraded, which is costly (OSSC Table 1006.34(1)).

CHAPTER 14.52 PROCEDURAL REQUIREMENTS

14.52.030 Approving Authorities

The approving authority for the various land use <u>and</u> <u>ministerial</u> actions shall be as follows:

- C. Community Development Director. Land use actions decided by the Director are identified below. A public hearing is not required prior to a decision being rendered. Items with an "*" are subject to Director review as defined in the section of the ordinance containing the standards for that particular type of land use action. Decisions made by the Community Development Director may be appealed to the Planning Commission.
 - 1. Conditional use permits*.
 - 2. Partitions, minor.
 - 3. Replats, minor.
 - 4. Estuarine review.
 - 5. Adjustments*.

6.

- Nonconforming use changes or expansions*.
- 7. Design review*.
- 8. Ocean shorelands review.
- 9. Any land use action defined as a Type I or Type II decision for which the Community Development Director is the initial approving authority.
- 10. Any land use action seeking to modify any action or conditions on actions above previously approved by the Community Development Director where no other modification process is identified.
- <u>11. Ministerial actions necessary to implement Title XIV</u> of the Newport Municipal Code, including final plats,

property line adjustment conveyance documents, public improvement agreements, temporary uses (unless an alternative process is provided), and confirmation that building permits satisfy clear and objective approval standards.

Staff: This revision is needed to clarify that it is the Community Development Director, or designee, that is responsible for carrying out ministerial actions. Common types of ministerial actions are also listed.

Senate Bill 1537

Senate Committee on Housing and Development

Matthew Tschabold Governor's Office

MORE HOUSING SUPPLY

means

LOWER HOUSING PRICES FOR OREGONIANS.



Office of Oregon Governor TINA KOTEK

SB 1537: Boosting Housing Production

Creates the Housing Accountability and Production Office

• Allows for more land supply \leftarrow

ONE TIME TOOL FOR CITIES TO ADD LAND TO THEIR URBAN GROWTH BOUNDARY FOR HOUSING.

• Requires a portion of new development to be affordable

Climate friendly homes

GRANTS TO REDUCE THE ENERGY BURDEN FOR LOW-INCOME OREGONIANS ONE OF THE STRONGEST AFFORDABILITY REQUIREMENTS IN THE COUNTRY

Funding for housing production tools

5500 MILLION INVESTMENT PACKAGE FROM EXISTING STATE RESOURCES





Sections 1-7: Housing Accountability and Production Office

Supporting housing developers and cities in implementing state housing production laws

- Venue for ensuring local land use codes and decisions meet state law
- \$10 million in technical assistance funds for local governments
- Voluntary services such as mediation, model codes, and ready build plans
- Coordination of state agencies involved in housing production
- Avenue for resolving disputes prior to a more formal LCDC or LUBA process
- Voluntarily compliance mechanisms
- If needed, mandatory compliance mechanisms

Sections 8-9: Opting in to Amended Housing Regulations

Allowing housing developers with development applications to opt into new housing laws

- Housing developers can stay with old standards or opt into <u>all</u> new standards
- Decision must occur prior to public notice and review process
- Housing developer does not need a new application submission
- Cities and counties can require additional information, if needed
- Housing developer does not have to pay duplicative fees
- Cities and counties can charge fees for additional work or cost

Sections 10-11: Attorney Fees for Approved Housing

Provides attorney fees when LUBA affirms approval of housing to discourage frivolous appeals

- Extends attorney fee eligibility for affordable housing and public housing
- Applies only to housing approved by local government
- Applies only when LUBA affirms local government approval

Sections 12-36: Financial support for housing development

Programs providing financial assistance at all stages of the housing development process

Local housing infrastructure planning capacity

• \$5 million

Site acquisition funding

• \$40 million

Site mitigation and readiness funding

• \$10 million

Infrastructure for housing funding

• \$200 million

Moderate income housing financing • \$200 million

Climate + housing incentives

• \$20 million

Sections 12-36:

Financial support for housing development

Programs providing financial assistance at all stages of the housing development process

Key aspects of most financial programs:

- Grants for very-low-, low-, and moderate-income housing
- Loans for all other housing
- Minimum density requirements, focusing on small and moderate size homes that are more affordable
- 25% set asides for small and mid-size cities and tribes
- Local coordination, with broad provider eligibility for funds

Sections 37-43: **Design and Development Adjustments**

Temporarily allows adjustments to specific housing land use standards to facilitate more housing

- Specific to new housing units in new construction projects
- Only applies to select land use requirements for housing development
- Projects must meet minimum density requirements, focusing on small and moderate size homes that are more affordable
- Does not apply to natural resource or environmental land use regulations
- No more than 10 adjustment requests allowed
- Two-track exemption process for local governments that provide flexibility

Operative date: January 1, 2025 Sunset: January 2, 2032

Sections 44-47: Limited Land Use Decisions

Temporarily ensures administrative decisions are via administrative processes

- Only applies to housing decisions within cities
- Ensures select land use decisions that are administrative in nature go through an administrative process
- Exemption process if cost prohibitive to local governments

Operative date: January 1, 2025 Sunset: January 2, 2032

Sections 48-60:

One-time Site Addition to UGBs

Temporarily allows, once, cities to add 150 or 75 acres of land for housing

- Cities must meet land <u>and</u> affordability need metric for eligibility
- Land added can only be urban reserve, non-resource land, or exception land

 no high-value farm or forest land outside of urban reserves already
 designated for future urban development
- Cap of 150 or 75 acres, depending on city size
- Cumulative cap of 600 acres for cities within Metro UGB
- 30% of housing must be legally restricted as affordable

Sections 48-60:

One-time Site Addition to UGBs

Temporarily allows, once, cities to add 150 or 75 acres of land for housing

Requires binding complete communities concept plan that includes:

- Mandatory affordability
- Minimum density
- Integrated mixed-use residential areas for complete communities
- Transportation network planning
- Open space, scenic, historic, and natural resource goal protections
- Natural hazard protections
- Binding agreements for all necessary urban services

Sections 48-60:

One-time Site Addition to UGBs

Temporarily allows, once, cities to add 150 or 75 acres of land for housing

Alternative lower impact options instead of main option:

- Simplified land exchange for roughly the same acreage
- Small scale 15-acre option without complete communities requirements
 - Mandatory 30% affordability still applies

Questions?



Department of Land Conservation and Development

Director's Office 635 Capitol Street NE, Suite 150 Salem, Oregon 97301-2540 Phone: 503-373-0050 Fax: 503-378-5518 www.oregon.gov/LCD

To: Senator Kayse Jama, SD-24 Chair of the Senate Committee on Housing and Development Senator Dick Anderson, SD-5 Vice-Chair of the Senate Committee on Housing and Development Members of the Senate Committee on Housing and Development



From: Brenda Bateman, Director Palmer Mason, Senior Policy Advisor Ethan Stuckmayer, Housing Division Manager

Date: February 16, 2024

Subject: SB 1537 Implementation - Housing Accountability & Production Office

The purpose of this memorandum is to establish, in writing, the commitments by the Department of Land Conservation and Development (DLCD) in the establishment and operation of the Housing Accountability and Production Office proposed in SB 1537. The department is committed to establishing and implementing this office in a manner that provides opportunities for local governments, Tribal nations, developers and property owners, community partners, and other interested parties to share input into how the office meets its statutory responsibilities – increasing housing production and the correct implementation of housing production laws.

Per SB 1537, DLCD, in conjunction with the Department of Consumer and Business Services (DCBS), has been tasked with establishing a Housing Production and Accountability Office (HAPO) to support local governments in facilitating and increasing housing development to meet the needs of Oregon communities. Consistent with this mission, DLCD offers the following commitments to assure local governments, Tribal nations, developers and property owners, community members, and other interested parties of our intention to ground implementation of HAPO on the tenets of collaboration, transparency, and engagement:

"Collaboration first, enforcement last" approach: As specified in SB 1537, DLCD commits to implementing HAPO so that financial and technical support and assistance to cities and developers is emphasized as the preferred approach to compliance with state housing law. HAPO intends to serve as a technical resource for cities and developers, engaging with them to overcome barriers to housing production and affordability in a way that recognizes local challenges and constraints, whether in planning, engagement, technical, or financial support. DLCD's commitment is to prioritize partnership and engagement with local jurisdictions, and that this principle will form the framework from which HAPO operates. Only once opportunities for assistance, education, funding, and mediation have been considered will HAPO contemplate pursuing an enforcement action for a specific complaint or for a continued pattern and practice of noncompliance with state housing law.

Development and implementation of HAPO: In coordination with the DCBS, DLCD commits to creating regular opportunities for taking comments from local governments, Tribal nations, developers and property owners, community partners, and other interested parties on the standup and implementation of HAPO. DLCD understands that this input is critical to the ultimate success and efficacy of the office. Specifically, DLCD intends to hold pre-implementation meetings with local governments and other interested parties to inform the creation and rollout of HAPO. It should be noted however that DLCD and DCBS have only had preliminary conversations about how this coordination and additional engagement opportunities might take place. The agencies do not yet have a specific engagement plan as those conversations will start in earnest if the bill is adopted. In addition, once HAPO is operational, DLCD will periodically consider changes to the program based on the needs of local governments, Tribal nations, developers and property owners, community partners, and other interested parties - feedback and changes will be assessed through the framework and objective of the office, increasing housing production and the correct implementation of housing production laws. To that end, DLCD will hold at least two meetings per year for the explicit purpose of providing updates on implementation and to provide a forum for questions and input about the work of the office.

Duplicative enforcement: To address concerns about the exercise of enforcement authority in instances of overlapping authority, DLCD commits that the department will not simultaneously pursue an appeal to the Land Conservation and Development Commission (LCDC) and an enforcement action by HAPO to address the same instance of a violation to state housing laws. However, this commitment does not preclude HAPO or any other program at DLCD from commenting on or engaging in the matter, offering technical assistance, or advising parties on how to comply with state housing law. Furthermore, in cases involving non-housing issues that may affect compliance with state housing law such as natural hazard or resource land concerns, any DLCD program may pursue any enforcement actions deemed necessary to ensure consistency with applicable statutes and rules.

Sharing data and information about best practices to facilitate housing production: DLCD

intends for HAPO to be both a generator and repository of information about how to address both state and local actions or decision-making that may create barriers to housing production. This work will include, but is not limited to, what barriers or issues should be prioritized for educational efforts and technical assistance, including funding, as well as recommendations on better alignment between state agency programs, local capacity and constraints, and Tribal governments' capacity and constraints. The overall goal would be to use collected data and information to inform regular conversations about creative and strategic solutions to the barriers and challenges of facilitating housing production.

CITY OF NEWPORT

169 SW COAST HWY

NEWPORT, OREGON 97365

COAST GUARD CITY, USA



phone: 541.574.0629 fax: 541.574.0644 http://newportoregon.gov

mombetsu, japan, sister city

February 9, 2024

The Honorable Kayse Jama, Chair Senate Committee on Housing and Development 900 Court St. NE, S-409 Salem, Oregon 97301

RE: Adjustment Provisions of SB 1537

Dear Chair Jama and members of the Committee,

The City of Newport would like to express its appreciation for the effort that has been made by the Governor's office to put together a comprehensive housing bill, with an eye toward accelerating statewide housing construction in the coming years. Unfortunately, we cannot support the adjustment provisions of the legislation, as drafted. If our City is to be compelled to grant adjustments to clear and objective land use and design standards that it has taken pains to craft in a manner that meets community objectives, then it is imperative that we realize additional housing, or more affordable housing. The adjustment provisions of the bill fall short in this regard, as the language fails to ensure that an applicant demonstrate the adjustment(s) they are seeking would actually create more housing units or make housing more affordable.

As a rural, tourist-oriented coastal community, Newport has long struggled with the challenges inherent to having a limited amount of available housing, and in particular affordable housing. The City has undertaken a number of tangible steps to promote housing construction, and those efforts are showing results. Over the last 10 years, the number of housing units built in Newport is more than 50% above what we are projected to need given our annual growth rate, and the average number of units over the last 5 years is 150% of our projected need. We are doing our part.

Unfortunately, the adjustment provisions of SB 1537 are more likely to complicate our efforts than help. We have worked closely with community partners to implement state guidance and model codes to support middle housing, and greater residential densities, and have seen positive results. With higher residential densities, it has become evident that requirements like lot coverage limitations and design standards are essential to promoting livable

communities that will thrive over the long run. We must be able to continue to utilize these tools, or risk losing community support for our efforts.

Most recently we completed multi-year comprehensive planning processes to produce a Housing Capacity Analysis and a Housing Production Strategy that were adopted by our City Council and approved by DLCD. The development of these plans involved considerable investment of our Community Development Department, community members, and stakeholders. We sincerely hope that Committee members take the time to review Newport's and other city's plans to understand our needs and strategies. Successful planning should recognize and build upon the efforts and successes already in place and should honor the efforts of our city governments, involved citizens and stakeholders.

We respectfully request that the adjustment provisions in SB 1537 be eliminated. If that is not possible, then we ask that you exempt jurisdictions where housing is being built at a pace that meets or exceeds their projected annual need. Alternatively, you might consider packaging the adjustment provisions as a set of tools that the new Housing Accountability and Production Office can use to help facilitate housing construction in circumstances where barriers are preventing it from happening.

Thank you for your time and consideration.

Sincerely,

Jan Kaplan, Mayor

City of Newport

<u>CITY OF NEWPORT</u> 169 SW COAST HWY NEWPORT, OREGON 97365

COAST GUARD CITY, USA



OREGON

phone: 541.574.0629 fax: 541.574.0644 http://newportoregon.gov

mombetsu, japan, sister city

May 9, 2023

Chair Julie Fahey House Committee on Rules Oregon State Capitol 900 Court Street NE Salem, OR 97301

Dear Chair Fahey, Vice Chairs Breese-Iverson and Kropf, and Members of the Committee,

It is our understanding that your committee will hold a hearing this afternoon on -5 and -6 amendments to HB 3414, a bill introduced on behalf of Governor Kotek to promote housing construction by requiring cities approve variances/adjustments to certain land use standards. If you believe that this approach has merit and should advance, then we urge you to support the -5 amendments.

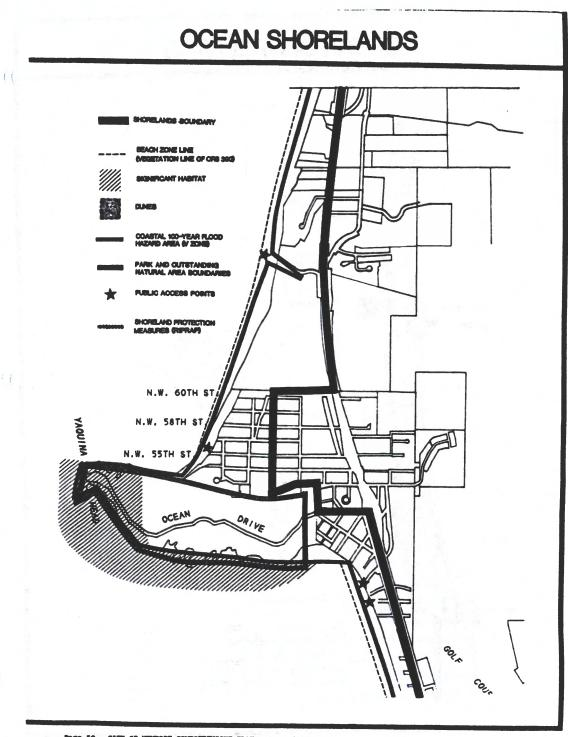
Our City Council has deep concerns with the variance/adjustment concept embedded in this bill. When a local government approves a variance/adjustment, it is authorizing someone to use their property in a manner that others cannot. This has always required there be justification to support such an action. Section 2 of the -6 amendments requires no justification. There is no requirement that a developer establish that a variance/adjustment will accelerate the pace of residential development, result in additional residential units, or enhance affordability. Section 2 of the -5 amendments, on the other hand, requires a developer demonstrate that these objectives will be achieved. If we are to be compelled to grant variances/adjustments to clear and objective land use standards that the City has taken pains to craft in a manner that meets community objectives, then it is imperative that we realize additional housing, or more affordable housing, as a result. Section 2 of the -5 amendments provides that assurance.

We here in Newport share your concerns about the lack of affordable housing, and we have taken tangible steps over the last 10-15 years to facilitate the construction of such housing in our community. More needs to be done, and we recognize that, and hope that the legislature will partner with us to achieve this shared objective. Thank you for your time and consideration.

Dean Sawyer, Mayor City of Newport, Oregon

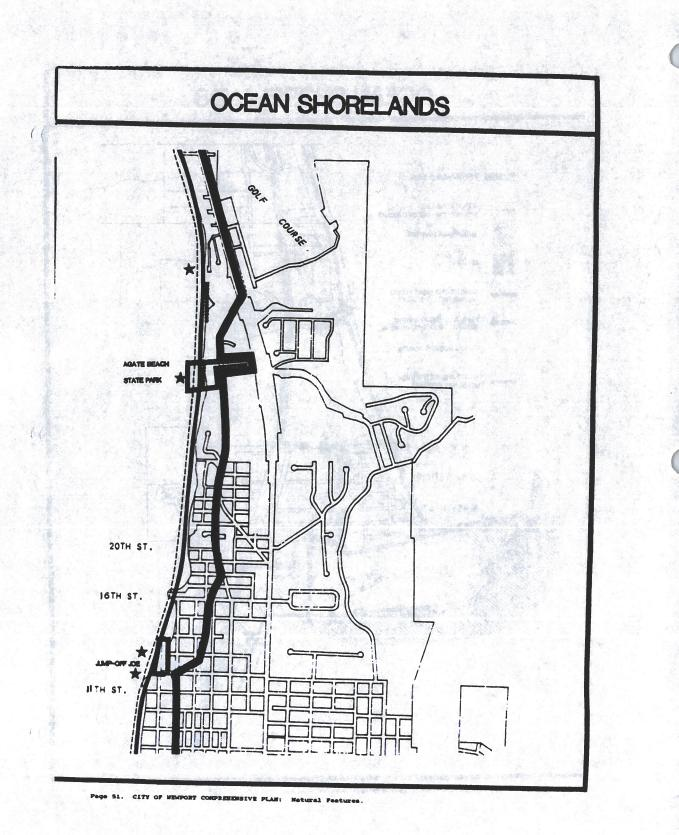
xc Representative David Gomberg Senator Dick Anderson

Spencer Nebel, City Manager City of Newport, Oregon

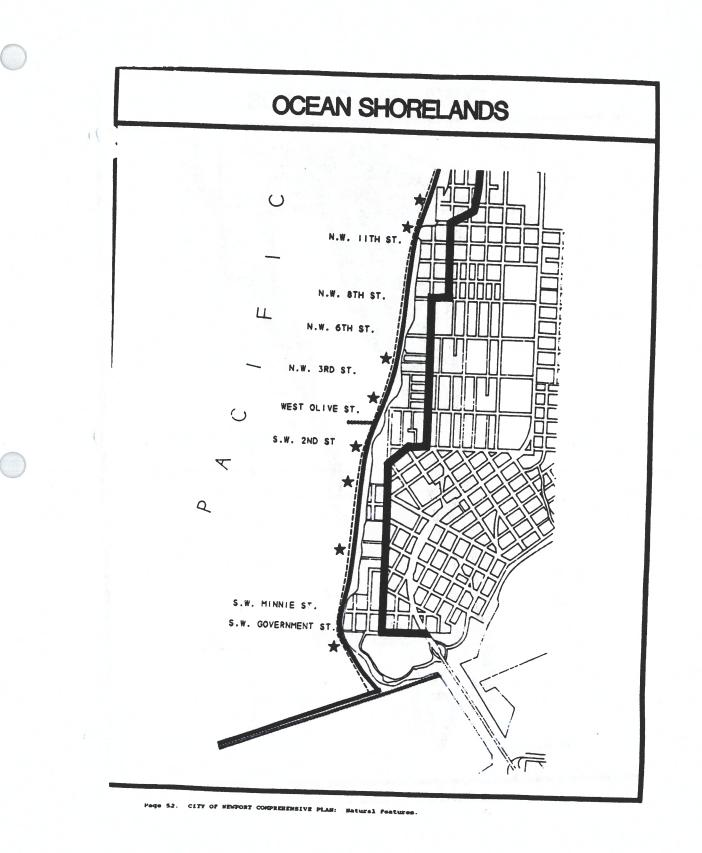


Page 50. CITY OF NEWPORT COMPRESENSIVE PLAN: Natural Pestures.

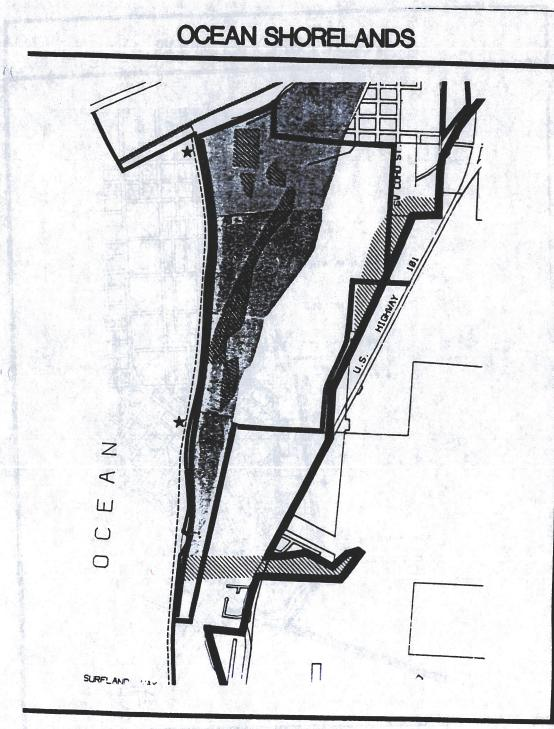
Page 51. CITY OF NEWPORT COMPREHENSIVE PLAN: Natural Features.



Page 52. CITY OF NEWPORT COMPREHENSIVE PLAN: Natural Features.

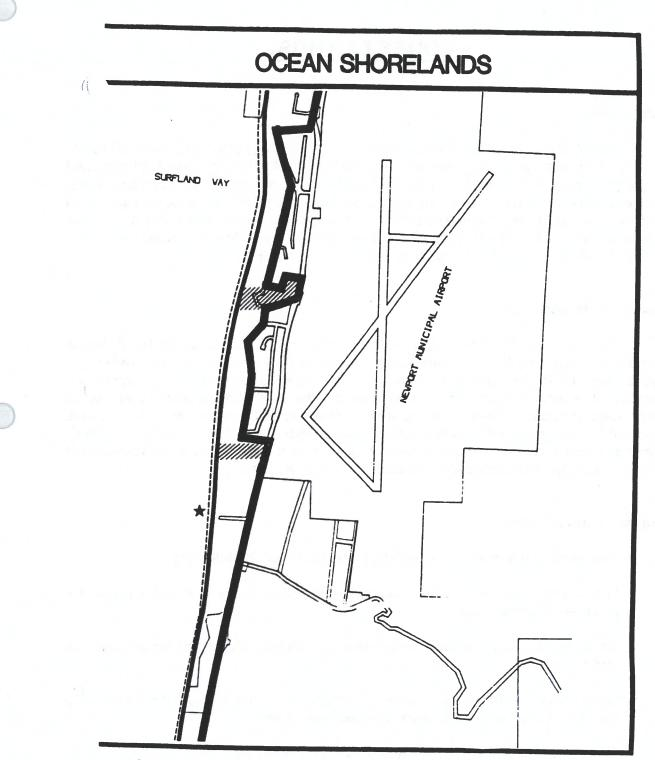


Page 53. CITY OF NEWPORT COMPREHENSIVE PLAN: Natural Features.



Page 53. CITY OF MEMPORY COMPREHENSIVE PLAN: Natural Postures.

Page 54. CITY OF NEWPORT COMPREHENSIVE PLAN: Natural Features.



Page 54. CITY OF NEWFORT COMPRESENSIVE PLAN: Matural Pestures.

Page 55. CITY OF NEWPORT COMPREHENSIVE PLAN: Natural Features.

FOREST LANDS

Introduction:

Forest lands comprise more than 90% (572,000 acres) of the total area of Lincoln County. They are the source of raw materials for the county's leading industry: timber and forest products. Forest lands provide the watersheds necessary for municipal water supplies and for recreation, and they are the principal habitat for big game and spawning and nursery areas for anadromous fish. Consequently, forest lands are a valuable aesthetic, economic, and recreational resource. Within the city's urban growth boundary (UGB), however, commercial forestry is neither visible nor desired.

Economic Importance:

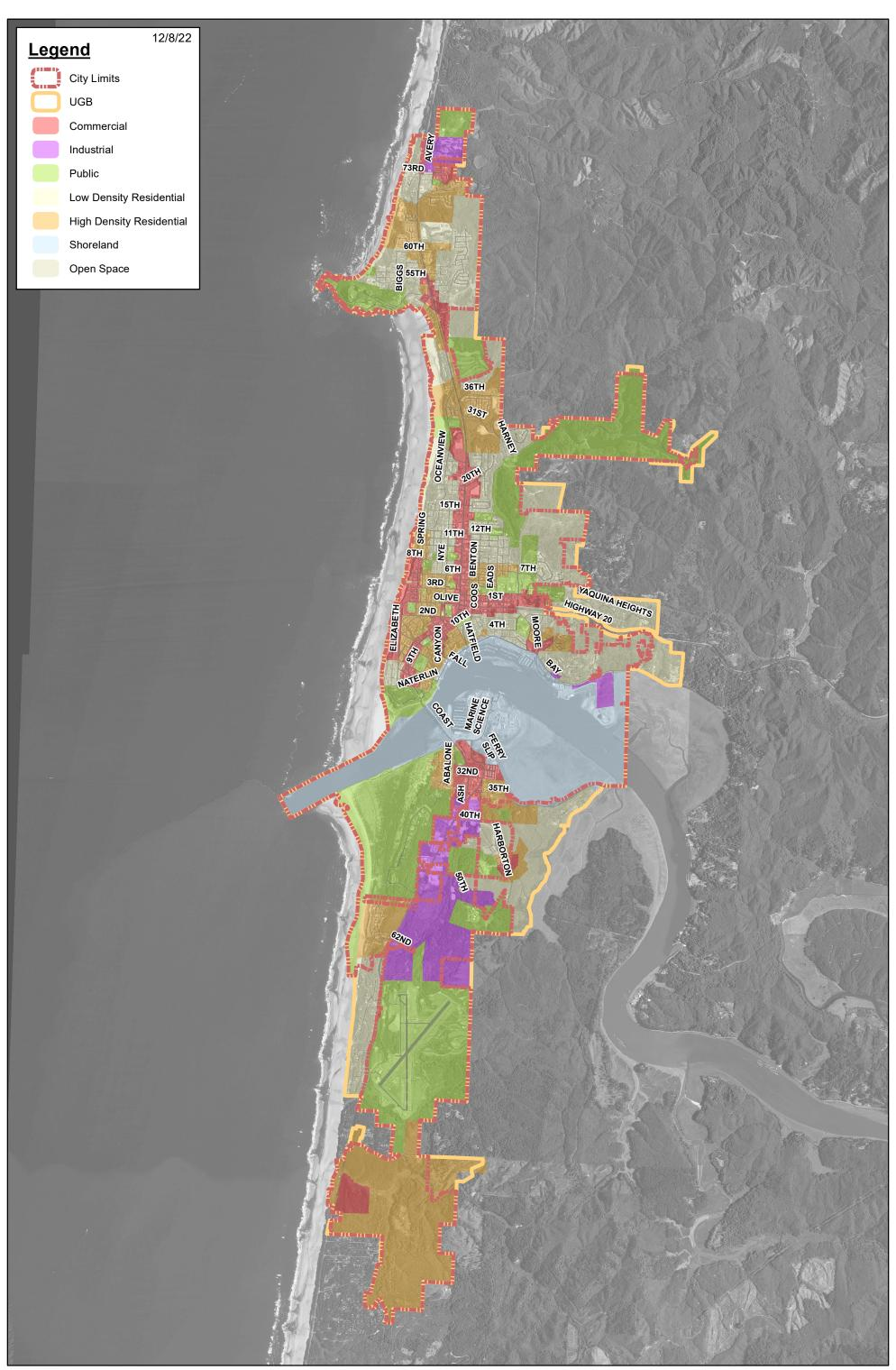
The relevance of these holdings to the economic well being and livability of Lincoln County is evident. Forests are a renewable, productive resource of importance not only to the county, but to the state and nation as well. Because of its various interests, the Newport area faces a major challenge in balancing the competing needs for commercial forest uses, outdoor recreation, environmental protection, and urban uses. To this end, Newport has two major tasks in the Comprehensive Plan: First, there must be an identification of those lands that are forest lands; and, second, there must be a determination of the ultimate disposition of those lands during the next 20 years.

Forest Lands Identified:

The criteria for identifying Newport's forest lands are the following:

- Lands composed of existing and potential forest lands that are suitable for commercial forest uses.
- Other forested lands needed for watershed protection, wildlife and fisheries habitat, and recreation.
- Lands where extreme conditions of climate, soil, and topography require the maintenance of vegetative cover irrespectively of use.
- > Other forested lands in urban and agricultural areas that provide urban buffers, windbreaks, wildlife and fisheries

Page 56. CITY OF NEWPORT COMPREHENSIVE PLAN: Forest Lands.





City of Newport Community Development Department 169 SW Coast Highway Newport, OR 97365 Phone:1.541.574.0629 Fax:1.541.574.0644

Newport Comprehensive Plan Map

-Image Taken July 2009 4-inch, 4-band Digital Orthophotos



94

oversout This map is for informational use only and has not been prepared for, nor is it suitable for legal, engineering, or surveying purposes. It includes data from multiple sources. The CRy of Newport assumes no responsibility for its compilation or use and users of this information are cautioned to vering al information with the City of Newport Community Development Department.

City of Newport

Memorandum

To: Planning Commission/Commission Advisory Committee

From: Derrick I. Tokos, AICP, Community Development Director

Date: March 7, 2024

Re: Finalized List of Fiscal Year 2024/25 Goal Setting

Attached is a finalized list of Planning Commission Goals for FY 2024-25, incorporating feedback from your last work session. I'll have the document teed up in MS Word format should you desire to make further changes. Some of the goals have been reworded a bit from the FY 2023-24 draft, so I have included a copy of that for reference as well.

See you on Monday!

<u>Attachments</u> Draft Planning Commission FY 24-25 Goals Planning Commission FY 23-24 Goals

PLANNING COMMISSION FISCAL YEAR 2024-25 GOALS

- Substantially complete and initiate implementation of the City Center Revitalization Plan, which includes a decision on the couplet option.
- Implement recommendations of the Parking Study by engaging Nye Beach businesses and residents regarding appropriate permit and timed parking solutions for the Nye Beach area.
- Pursue annexation of unincorporated "island properties" to normalize the city limits, if found to be feasible.
- Leverage the recently adopted Housing Production Strategy and other opportunities to increase supplies of affordable and workforce housing, including rentals for the community.
- Secure funding from the State of Oregon to undertake an economic opportunity analysis that includes an update to the City's buildable lands inventory
- Implement recommendations from the Homelessness Taskforce that rely upon revisions to city land use regulations.
- Update the City's Erosion Control and Stormwater Management Standards for private development.
- Support City Council Dark Sky Lighting Initiatives
- Initiate any needed refinements to Historic Nye Beach Design Review Overlay
- Update Commercial/Multi-Family Code to include more bike racks and covered bike storage
- Review obsolete items in the Comprehensive Plan for historical resources, and other sections to determine whether these items should remain in the Plan or be managed separately (NEW).

RANNING COMMISSION FY 2023-24

City of Newport, OR :: Goals

Goal#	Goal Title	Goal Type	Goal Text	V2040 Strategies		Objectives
3	Lay the groundwork for a set of regulations and incentives to pair with the Transportation System Plan update that will facilitate revitalization of the US 101 / 20 corridors, including the City Center area.	2-5 Years		A3 A4 A5 A6 F4	474 475	Conduct business outreach and market analysis. Recruit advisory committee. Develop an adoption ready set of plan/code amendments and a business facade improvement program.
5	Initiate updates to Newport commercial / industrial buildable lands inventory.	2-5 Years		A1 A4 C3	inventory.	Initiate updates to Newport commercial / industrial buildable lands Coordinate with DLCD to define project scope and secure planning
6	Update off-street parking requirements in line with Parking Study or related recommendations adopted by the City Council.	2-5 Years		A14 C1 C8		Update off-street parking requirements in line with Parking Study or endations adopted by the City Council.
9	Implement recommendations from the Homelessness Taskforce that rely upon revisions to City land use regulations.	Ongoing		A2		Implement recommendations from the Homelessness Taskforce evisions to the City land use regulations.
42	Implement Recommendations from US 101 Corridor Refinement Plan	2-5 Years		A3 A14		Pursue annexation of unincorporated "Island properties" to normalize found to be feasible.
43	Initiate any Needed Refinements to Historic Nye Beach Design Review Overlay	Ongoing		A6 F4	Beach as part of	Examine the feasibility of a neighborhood visioning process for Nye f a review of any needed updates to the Design Review Overlay. Initiate refinements to the Historic Nye Beach Design Review Overlay,
45	Update the citys Erosion Control and Stormwater Management Standards for Private Development	2-5 Years		B1 B5	systems for sma	Identify stormwater management options that include boilerplate all scale development projects. Develop standards that can reasonably be implemented at existing
46	Support City Council Dark Sky Lighting Initiatives	2-5 Years		B6	street lights and 488 residential cons 489	Initiate project after City Council puts in place a plan for retrofitting I lights at city facilities. Develop outdoor lighting standards for new commercial and truction that conform to dark sky requirements. Prepare informational materials to inform the public about the Citys ad where dark sky compliant fixtures can be purchased.
47	Update Commercial/Multi-Family Code to Include More Bike Racks and Covered Bike Storage	Ongoing		A11 A15	496	Identify best practices and provide Commission with options. Coordinate changes with Parking Advisory Committee. Prepare adoption ready set of amendments for Council

GAR GARRENIN' BECHT TO MUR BOUND WORK AND INC.

V2040

Strategies A2 A6 A7

Assess and resource priority strategies, as it relates to the Planning 661 Commissions responsibilities.

Objectives

86

Goal#

49

Goal Title

Implement Housing Production

Strategy Recommendations

Goal

Type

2-5

Years

Goal Text

An HB2003 Complaint Housing Production

Strategy will be completed at the end of FY

22/23, outlining steps the City needs to take to facilitate construction of needed housing. This will require implementation, and may necessitate changes to land use codes.

Tentative Planning Commission Work Program (Scheduling and timing of agenda items is subject to change)



February 26, 2024 Work Session

- Planning Commission FY 24/25 Goal Setting Session
- City Zoning Requirements for Public/Private Schools

February 26, 2024 Regular Session

- Final Order and Findings File No. 1-CUP-24, Coffee Shop at 146 SW Bay Blvd
- Public Hearing on File No. 3-Z-23, Removing Regulatory Barriers for Needed Housing

March 11, 2024 Work Session

- Discuss Implementation Steps for SB 1537 "Governors Housing Bill" (Enrolled)
- Finalize Planning Commission FY 24/25 Goals

March 11, 2024 Regular Session

• Approval of Commission's FY 24/25 Goals

March 25, 2024 Work Session

- Review Draft Amendments to Implement SB 1537
- Review of Draft Comprehensive Plan Amendments to Implement the Estuary Management Plan

March 25, 2024 Regular Session

Initiate Legislative Process to Implement SB 1537

April 8, 2024 Work Session

- Review Draft Land Use and Map Amendments to Implement Updated Estuary Management Plan
- Status of South Beach Island Annexation Project
- Overview of Comprehensive Plan Refinement Project (Beth Young)

April 8, 2024 Regular Session

- Initiate Legislative process to Amend the City's Comprehensive Plan and Zoning Code to Implement the Updated Estuary Management Plan
- Placeholder for Public Hearing on Harbor Freight Sign Variance

April 22, 2024 Work Session

- Discuss updated schedule and outreach for City Center Revitalization Plan
- Overview of Draft Wastewater Master Plan (Engineering Staff)

April 22, 2024 Regular Session

• Public Hearing on Draft Amendments to Implement SB 1537

May 13, 2024 Work Session

- Review Draft Comprehensive Plan Refinement Project Plan Amendments (Beth Young)
- Scope of Work for Water System Master Plan Update
 - May 13, 2024 Regular Session
- Initiate legislative process on Draft Comprehensive Plan Refinement Project Plan Amendments
- Hearing on Comprehensive Plan/Zoning Amendments Implement the Updated Estuary Mgmt Plan
- Placeholder for Public Hearing on Next Phase of Wilder Planned Development

May 28, 2024 Work Session

- Review Draft Comprehensive Plan and Code Updates to Adopt the Wastewater Plant Master Plan
- Scope of Work for Updating Newport's System Development Charge Methodology

May 28, 2024 Regular Session

• Public Hearing on Estuary Management Comprehensive Plan and Zoning Code Updates