

#### PARKING STUDY ADVISORY COMMITTEE AGENDA <u>Tuesday, June 04, 2019 - 3:00 PM</u> <u>Newport City Hall, Council Chambers, 169 SW Coast Hwy, Newport, OR 97365</u>

The meeting location is accessible to persons with disabilities. A request for an interpreter for the DEAF AND HARD OF HEARING, or for other accommodations for persons with disabilities, should be made at least 48 hours in advance of the meeting to Peggy Hawker, City Recorder at 541.574.0613.

The agenda may be amended during the meeting to add or delete items, change the order of agenda items, or discuss any other business deemed necessary at the time of the meeting.

#### 1. INTRODUCTIONS

- 1.A Review and Amend Agenda, as Needed.
- 1.B Confirm April 30, 2019 Meeting Minutes April 30 2019 Parking Study Minutes.pdf
- 2. DISUCSSION ITEMS
- 2.A Draft Public Parking Facilities Element Amendment to the Newport Comprehensive Plan Staff Cover Memo.pdf Parking Facilities Element of the Comprehensive Plan 5-31-19.pdf
- 2.B Draft Ordinance Establishing a Standing Parking Advisory Committee Markup Copy of Ordinance Creating Parking Advisory Committee.pdf

- 2.C Draft Resolution Continuing Existing Parking District Business License Fees Resolution \_\_\_\_\_ - Continuing Existing Parking District Business License Surcharge.pdf
- 2.D Email from Chris Torp Torp Email 4-30-19.pdf
- 3. PUBLIC COMMENT
- 4. NEXT MEETING

#### Parking Study Advisory Committee

The Parking Study Advisory Committee met on the above date in the Council Chambers of Newport City Hall. In attendance were Fiona Parsons, Aaron Bretz, Linda Neigebauer, Roland Woodcock, Jeanne Bailey-Moe, Veronica Wellemin, Jody George, Gary Ripka, Jeff Lackey, Janet Webster, Lucinda Chapman, Laura Anderson, Susan Spencer, Peggy Hawker, Jason Malloy, Sharon Snow, Wendy Engler, Frank Geltner, Bill Branigan, Tom Webb, and Derrick Tokos.

#### **CONFIRM MINUTES**

MOTION was made by Neigebauer, seconded by Geltner, to approve the minutes of March 11, 2019. The motion carried unanimously in a voice vote.

#### **DISCUSSION ITEMS**

<u>Previous Meeting Follow-up Discussion</u>. - Tokos reported the Port of Newport parking payments are done under an Intergovernmental Agreement that needs to be updated, and the last payment was for 2017-2018. He added he will follow-up with the city finance department about fishermen with business licenses to sell off of the docks. He stated Apollos will likely be demolished after the summer, and renovations at Ripley's will begin soon.

<u>Overview of Committee</u>. Tokos reported in Newport there are three special parking areas, the Bayfront, City Center, and Nye Beach. He said each one has developed so that public parking is relied upon to meet parking needs. He explained in 2016, the city initiated a study to help understand how the parking areas are functioning and make recommendations for management. He said the study wrapped up in 2018, and the recommendation was to have metering in the Bayfront and parts of Nye Beach. He added the city found a general receptiveness to trying this in Bayfront, but Nye Beach is not comfortable with metering.

Bailey-Moe reported the petition signed by 30 business-owners in Nye Beach showed they are against metered parking. She said the group believes parking meters would have a negative impact and be a detriment to visitors. Webb suggested a seasonal approach in Nye Beach. Anderson said she supports metering in the Bayfront.

Revisions to Draft Amendments to Public Facilities Element of the Comprehensive Plan. Tokos introduced the agenda item. Neigebauer recommended changing the sentence "A key component is metering public parking in portions of the Bayfront and Nye Beach," on page 12. Tokos said he will clarify the Nye Beach portion. Webster suggested removing the study from the plan and referencing it in an appendix. Engler expressed concern with Nye Beach Structured Parking as a Capital Project. Webster suggested the introductory paragraph say potential capital projects rather than recommended. She added including language recognizing difference different districts and seasonality in Goal 3. Tokos asked if the Parking Economic Improvement District in Nye Beach needs to be expanded. Geltner suggested moving the boundary line to Ninth Street, and Webster suggested Eighth Street. The committee agreed that changing the boundary is an option worth pursuing.

Tokos suggested the committee meet again to finish working through the agenda.

#### **ADJOURNMENT**

Having no further business, the meeting adjourned at 4:59 P.M.

# **City of Newport**

S

# Memorandum

To:	Parking	Study	Advisory	Committee
-----	---------	-------	----------	-----------

From: Derrick I. Tokos, AICP, Community Development Director

Date: May 31, 2019

Re: Agenda Items for the June 4<sup>th</sup> Committee Meeting

Enclosed is a final draft of the Comprehensive Plan amendments incorporating the latest round of requested revisions. The amendments will need to go through a legislative adoption process, which involves public hearings before the Planning Commission and City Council. Staff has tentatively scheduled this as a July 8, 2019 work session item for the Commission. If, after that meeting, the Commission were to formally initiate the legislative process, then a public hearing would be scheduled for August 26<sup>th</sup> or September 9<sup>th</sup>. The Advisory Committee should consider whether or not it wants to make a recommendation and, if so, what form that should take. Below is a sample motion that could be made if a majority of the committee is in favor of the Planning Commission taking up the amendment.

"I move that the committee recommend the Newport Planning Commission initiate the legislative process to amend the Newport Comprehensive Plan to add a new Public Parking Facilities Element as outlined in the draft set of amendments dated May 31, 2019."

Also on the agenda for the groups consideration is the ordinance establishing a standing parking advisory committee. We weren't able to get to it at the last meeting. This would be a reasonable time for the group to discuss whether or not it wants to use this opportunity to transition work on parking issues to the new committee, as it would be an appropriate time to make the change.

Lastly, a draft fee resolution is included for your consideration. It is needed to keep the existing business license surcharges in place until a decision is made regarding alternative funding. There was general agreement amongst the committee members that this should be done. The fees are already in the fee schedule reviewed by the Newport Budget Committee. This resolution would be presented on June 17<sup>th</sup>, the same evening as the budget is to be adopted, and provides context for what the fees are and why they should be continued. I welcome any comments you may have on the resolution.

Cris Torp couldn't make the last meeting and provided written comment. He copied the committee on the email, and it was available as a handout; however, there wasn't time at the meeting to discuss it. It is included as an agenda item for this meeting.

#### Attachments:

Draft Public Parking Facilities Element Amendment to the Newport Comprehensive Plan, dated 5-31-19 Draft Ordinance Establishing a Standing parking Advisory Committee Draft Resolution Setting Parking District Business License Fees Torp Email, dated 4-30-19

### PUBLIC PARKING FACILITIES

In 2016, the City of Newport commissioned the preparation of a Parking Management Plan to identify strategies to maximize available parking supply in the Bay Front, Nye Beach, and City Center areas of Newport to support a vibrant working waterfront, tourist and general retail oriented commercial businesses, and mixed use neioghborhoods. Each of these areas within the City is densely developed with much of the parking demand being met with on-street spaces and public parking lots.

Historically, persons developing commercial property in these areas have been allowed to pay a fee to the City in lieu of providing new off-street parking spaces to address the impacts attributed to their projects. That program proved outdated, and beginning in 2009 business owners petitioned the City to establish Economic Improvement or "Parking Districts" to fund parking system improvements through a business license surcharge. While the Parking Districts have been easier for the City to administer than a "payment in lieu" program, and have allowed for greater involvement from area business owners, neither approach provides a clear, long term strategy for how public parking assets should be managed nor have they generated sufficient funding to make meaningful improvements to the parking system.

Characteristics of each of the study areas is summarized as follows:

<u>Bay Front</u>: A working waterfront with a mix of tourist oriented retail, restaurants, fish processing facilities (e.g. Pacific Seafood), and infrastructure to support the City's commercial fishing fleet. The Port of Newport is a major property owner and a boardwalk and fishing piers provide public access to the bay. The area is terrain constrained, with steep slopes rising up from commercial sites situated along Bay Boulevard.

<u>City Center</u>: A "main street" style cluster of commercial buildings oriented along US 101 between the intersection of US 101 and US 20 and the Yaquina Bay Bridge. Many of the City's public buildings are within this district, including the Lincoln County Courthouse, Newport City Hall, 60+ Center, Recreation & Aquatic Center, and the Samaritan Pacific Hospital.

<u>Nye Beach</u>: A mixed-use neighborhood with direct beach access anchored by Performing Arts and Visual Art Centers. Commercial development is concentrated along Beach Drive and Coast Street, both of which include streetscape enhancements that encourage a dense pedestrian friendly atmosphere. This area includes a mix of retail, dining, lodging, professional services, galleries, single family homes, condominiums, long term and short term rentals.

The Parking Management Plan, prepared Lancaster StreetLab, dated March 9, 2018, includes an inventory and assessment of the condition of public parking assets in these commercial areas; detailed field survey data illustrating the utilization and turnover rates of parking spaces during peak and off-peak periods; a list of capital improvements needed to maintain and improve available parking, including possible upgrades to transit service; and financing strategies to fund needed improvements.

Development of the Parking Management Plan, summarized in this Public Facilities Element of the Newport Comprehensive Plan, was informed by public input from outreach events and the project advisory committee. That committee consisted of individuals representing tourist-oriented retail businesses, commercial fishing interests, seafood processors, residents, and affected government entities. Once the Parking Management Plan was complete, additional outreach was conducted with stakeholders in the community and the project advisory committee, over a period of several months, further refined many of the Plan's concepts and maps resulting in a the final set of recommendations contained in this document.

### **Existing Public Parking Assets**

To inform the preparation of the Parking Management Plan, city staff and the consultant inventoried the public parking assets in the Bay Front, Nye Beach, and City Center areas. Additionally, city staff conducted a field survey to assess the pavement condition of the public parking lots. Much of the work was performed in the spring/summer of 2016. Results were presented to the project advisory committee at its November 2016 meeting, and are summarized in Tables 1 through 3 below.

Table 1: Parking Lots <b>Facility</b>	Size (SF)	District	# Spaces	Condition
Abbey Street Lot	21,200	Bayfront	53 standard 2 ADA accessible	Poor
Abbey Street (right-of-way)	5,800	Bayfront	10 standard 2 ADA accessible	Good
Case Street (right-of-way)	3,600	Bayfront	6 standard 1 ADA accessible	Good
Canyon Way Lot	23,000	Bayfront	33 standard	Fair
Fall & Bay Street	8,600	Bayfront	13 standard 1 ADA accessible	Poor
Fall & 13th Street	11,800	Bayfront	22 standard	Fair
Hurbert (right-of-way)	13,400	Bayfront	28 standard	
Lee Street	11,000	Bayfront	19 standard	Good
Hatfield Lift Station	2,000	Bayfront	5 standard	Poor
13th Street (right-of-way)	3,200	Bayfront	7 standard	Poor
Angle Street Lot	30,000	City Center	53 standard 4 Recreational vehicle 3 ADA accessible	Good
City Hall Campus	57,900	City Center	107 standard 9 ADA accessible	Good
9 <sup>th</sup> and Hurbert	29,700	City Center	39 standard 5 Recreational vehicle 2 ADA accessible 2 EV charging stations	Fair
US 101 & Hurbert	9,200	City Center	18 standard 2 ADA accessible	Fair
Don & Ann Davis Park	9,800	Nye Beach	25 standard 2 ADA accessible	Good
Performing Arts Center	74,800	Nye Beach	143 standard 8 ADA accessible	Good
Jump-off Joe	6,100	Nye Beach	10 standard	Good
Nye Beach Turnaround	40,400	Nye Beach	45 standard 3 ADA accessible	Poor
Visual Arts Center	12,900	Nye Beach	21 standard 2 ADA accessible	Poor

#### Table 2: Striped On-Street Spaces

District	Streets	Striping (LF)	# Spaces
Bayfront	Bay Street, Bay Blvd, Canyon Way, Fall Street, Hatfield Drive, Lee Street, Naterlin Drive	5,280	386
City Center	Alder Street, Angle Street, Fall Street, Hurbert Street, Lee Street, US 101, 7 <sup>th</sup> Street, and 9 <sup>th</sup> Street	4,830	293
Nye Beach	Coast Street, Olive, and 3 <sup>rd</sup> Street	2,570	249

Public Parking Facilities Element to Newport Comprehensive Plan – May 31, 2019 DRAFT

#### **Pavement Condition Assessment**

A simplified Good-Fair-Poor asphalt pavement rating system was used to gauge the condition of the surface parking areas, with the resulting information being used to estimate funds needed to maintain the lots in good condition.

A <u>Good</u> condition rating was defined as a lot that appeared stable, with minor cracking that is generally hairline and hard to detect. Minor patching and deformation may have been evident.

A <u>Fair</u> condition rating was given to parking surfaces that appeared to be generally stable with minor areas of structural weakness evident. Cracking in these areas was easier to detect. Patching areas may have existed, but were not excessive and deformation may have been more pronounced.

Fatigue Cracking – Abbey Street Lot (2016)



A <u>Poor</u> condition rating was provided for parking areas with visible areas of instability, marked evidence of structural deficiency, large crack patterns (alligatoring), heavy or numerous patches, and/or deformation that was very noticeable.

The following is a brief description of factors that show the degree to which wearing surfaces are worn:

**Fatigue Cracking:** Sometimes called alligator cracking due to the interconnected cracks which resemble an alligator's skin, fatigue cracking is caused by load-related deterioration resulting from a weakened base course or subgrade, too little pavement thickness, overloading, or a combination of these factors.

**Deformation:** A distortion in asphalt pavement that is often attributed to instability of an asphalt mix or weakness of the base or subgrade layers. This type of distress may include rutting, shoving, depressions, swelling and patch failures.

**Edge Cracking**: Edge cracks are longitudinal cracks which develop within one or two feet of the outer edge of pavement. They form because of a lack of support at the pavement edge; which in this case would be poorly managed drainage that is undermining the road surface

**Raveling:** Raveling is the wearing away of the asphalt cement from the aggregate particles. This can occur as a result of normal wear over time and it can be exacerbated by such conditions as oil dripping from vehicles.

**Structural weakness**: When pavement conditions wear to the point that there is substantial fatigue cracking, deformation, and/or patching, it can no longer be preserved with a slurry seal and will need to be reconstructed.

The pavement condition assessment was for the travel surface only and did not factor in striping, signing, drainage, railing, sidewalk or other repairs that may be needed.

#### **Maintenance Schedule**

The pavement condition assessment informed the development of a maintenance schedule to identify the level of funding the City should reserve annually to maintain the travel surfaces of the public parking lots (Table 3). Lots that are in good condition can be maintained with a chip seal or slurry seal every 5-10 years, and this is typically done up to three times before the surface is reconstructed. Those in fair condition will need to be rebuilt sooner, and those in poor condition are not candidates for a seal coat, as such treatment is unlikely to extend the useful life of the pavement surface.

Annual estimates were further prepared to account for striping and other ancillary repairs that may be needed, such as drainage, sidewalk, or curb replacement. Placeholders were also provided for administration of a permit parking program and metering, should those elements be implemented. The annual maintenance needs were then broken out by commercial area (Table 4).

Parking Lot	District	Size (sf)	Spaces	Condition	1-5	Years	5-10	Years	10-15	o Years	15-2	0 Years
Angle Street Lot	City Center	30,000	65	Good			Seal	\$60,000			Seal	\$79,500
City Hall	City Center	57,900	112	Good			Seal	\$115,800			Seal	\$153,435
Don Davis Park	Nye Beach	9,800	25	Good			Seal	\$19,600			Seal	\$25,970
Performing Arts Center	Nye Beach	74,800	151	Good			Seal	\$149,600			Seal	\$198,220
Jump-Off Joe	Nye Beach	6,100	10	Good			Seal	\$12,200			Seal	\$16,165
Lee Street	Bay Front	11,000	19	Good			Seal	\$22,000			Seal	\$29,150
Abbey (ROW)	Bay Front	5,800	10	Good			Seal	\$11,600			Seal	\$15,370
Case (ROW)	Bay Front	3,600	6	Good			Seal	\$7,200			Seal	\$9,540
9 <sup>th</sup> & Hurbert	City Center	29,700	48	Fair	Seal	\$51,678			Rebuild	\$198,099		
US 101 & Hurbert	City Center	9,200	20	Fair	Seal	\$16,008			Rebuild	\$61,364		
Fall & 13 <sup>th</sup>	Bay Front	11,800	22	Fair	Seal	\$20,532			Rebuild	\$78,706		
Hurbert (ROW)	Bay Front	13,400	28	Fair	Seal	\$23,316			Rebuild	\$89,378		
Canyon Way	Bay Front	23,000	33	Fair	Seal	\$40,020			Rebuild	\$153,410		
Nye Beach Turnaround	Nye Beach	40,000	45	Poor	Rebuild	\$203,616			Seal	\$92,920		
Visual Arts Center	Nye Beach	12,900	21	Poor	Rebuild	\$65,016			Seal	\$29,670		
Fall & Bay	Bay Front	8,600	13	Poor	Rebuild	\$43,344			Seal	\$19,780		
Abbey Lot	Bay Front	21,200	53	Poor	Rebuild	\$106,848			Seal	\$48,760		
13 <sup>th</sup> (ROW)	Bay Front	3,200	7	Poor	Rebuild	\$16,128			Seal	\$7,360		
Hatfield Lift Station	Bay Front	2,000	5	Poor	Rebuild	\$10,080			Seal	\$4,600		
					Cost:	\$596,586		\$398,000		\$784,047		\$527,350
									-	Fotal Cost:	\$	2,305,983
										Annual		\$115,299

#### Table 4: Annual Maintenance Expenses

Parking District	Lot Resurfacing <sup>1</sup>	Ancillary Repairs <sup>2</sup>	Striping	Permit Program <sup>3</sup> (if implemented)	Metering <sup>3</sup> (if implemented)	Total
Bayfront	\$37,850	\$9,450	\$1,850	\$10,000	\$28,800	\$87,950
City Center	\$36,800	\$9,200	\$1,900	Not recommended	Not recommended	\$47,900
Nye Beach	\$30,500	\$7,650	\$1,450	\$10,000	\$13,200	\$62,800

1. Costs from pavement condition assessment prepared as part of parking study. Resurfacing costs proportioned by district with the cost of the Nye Beach Turnaround project being backed out since it has been funded with other resources.

2. Ancillary costs include repairs to drainage system, sidewalks, walls and railing when lots are resurfaced. Assumes 25% of resurfacing cost.

3. Annual maintenance costs are as outlined in the Study (\$500/pay station and \$100/sign).

#### Outreach

Buy-in from business owners, residents, and other affected parties is essential to the success of a parking management plan. To this end, a series of public meetings were held at the outset of work on the Parking Management Plan, with the goal of obtaining public input on opportunities and constraints with regard to parking management.

Meetings were held from 6:00 to 8:00 pm during the second week of April, 2016. One meeting was held for each of the three Parking Districts. The City Center district meeting was held on Tuesday April 12th; the Nye Beach district meeting was held on Wednesday April 13th, and the Bayfront District Meeting was held on Thursday April 14th. All meetings were open to the public and advertised publicly in advance of the meeting.

Before each of the above meetings, a walking tour of the study area took place that included the consulting team and a small handful of local stakeholders and business owners. These were advertised to local business owners and other stakeholders who have been active within management of the existing parking districts. In tandem with the formal meetings in the evening, this process provided an opportunity for additional public input during which some issues and potential solutions were discussed and incorporated into the Parking Management Plan.

Once the study was completed an additional round of outreach was conducted during the summer of 2018 with Bayfront, Nye Beach, and City Center businesses; the Port of Newport and commercial fishing community; Bayfront processors; Chamber of Commerce, and Rotary. Members of the project advisory committee and city staff attended each meeting and provided an overview of the study's recommendations. Feedback obtained at these meetings was used by the advisory committee to fine tune the studies recommendations.

#### Parking Management Plan Methodology

In order to gain an understanding of parking demand within each of the respective parking management areas, a detailed study of parking demand and utilization was conducted. The primary study days were Saturday August 27, 2016 and Saturday December 10, 2016. These days were selected because they were expected to represent typical weekend days (i.e., no special events or other unusual factors) during the peak tourism season and the slowest period of the year for tourism, respectively. Additional observations were conducted on Thursday August 25, 2016 in order to study differences between weekday and weekend demand patterns. The results of this analysis heavily inform the management recommendations that follow, and were used to project potential revenues and maintenance needs.

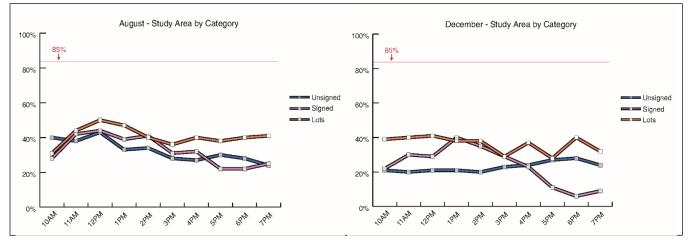
The methodology employed for this analysis consisted of two steps: an inventory of parking supply, including the number and types of stalls, followed by peak and off-peak occupancy and demand observations. To complete the first step, an inventory of the supply of parking stalls was conducted, tracking the number and location of parking spaces along each block face as well as designated users, maximum time stays, and other pertinent information as applicable. Locations and capacities of parking lots were recorded, and for on-street spaces, whether or not a space was marked was recorded. The inventory was conducted utilizing a tablet PC. Data collected in this step was used to set up data collection tools in the form of spreadsheets, to be used during the following step.

Following the inventory step, parking demand data was collected. The study area consisted of routes containing approximately 30 to 35 block faces of on-street parking as well as any lots along the route. Four routes were in Nye Beach, three were the Bayfront, and one was within the City Center district. Route sizes and configurations were designed such that data collectors were able to walk and collect data over the entire route once per hour without needing to work excessively quickly. Each parking space within the study area was thus visited once per hour from 10:00 AM to 7:00 PM.

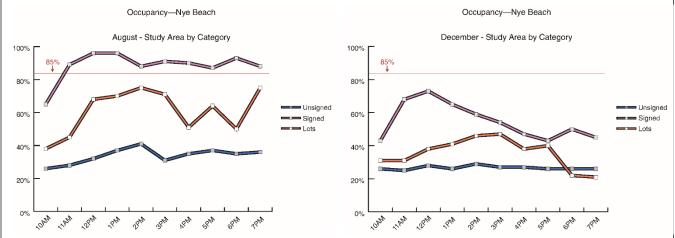
The data were collected on tablet PCs utilizing the route-optimized spreadsheets created during the inventory phase. During each hourly orbit of a given route, the first four digits of the license plate of each vehicle parked in a stall along the route were recorded, to allow for analysis of both occupancy and duration of stay.

Occupancy curves in Figures 1 to 3 below show overall parking occupancy throughout the study area for weekdays. In these figures, the time of day is shown on the horizontal axis and the percent of available parking that was observed to be occupied is shown on the vertical axis. Additionally, a line indicating an occupancy level of 85% is shown-this occupancy level is generally considered to be indicative of 'functionally full' parking. At parking occupancies at or near 85%, high instances of illegal parking, congestion attributed to vehicles cruising for parking, and other undesirable behaviors are often observed from frustrated drivers. Parking areas that are functionally full are candidates for "metering" as a tool to improve parking turnover.

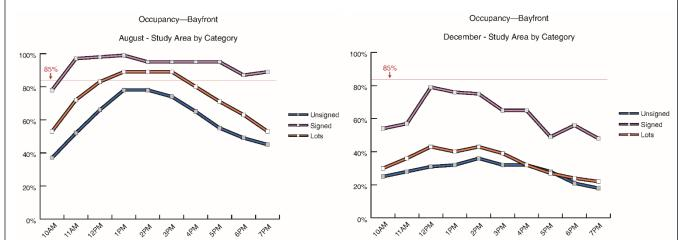
#### Figure 1: City Center Parking Utilization











Public Parking Facilities Element to Newport Comprehensive Plan – May 31, 2019 DRAFT

Survey data was also used to identify the percentage of overall occupancy (hourly), percentage occupancy by street block (hourly), average stay length (Signed, Unsigned, Overall Study Area), percentage overstays (Signed Stalls), Unique Vehicle Served Daily (Signed Stalls). It is broken down in charts graphics, with more detailed analysis, in the Lancaster Parking Management Plan, included in the appendices to this Plan.

#### Recommendations

Recommendations from the Lancaster Parking Management Plan, as amended by the project advisory committee, are summarized below and further refined in the goals and policies section of the Public facilities Element of the Newport Comprehensive Plan.

#### Demand Management

- Implement metered zones, permit zones, and hybrid permit/meter zones for high demand areas along the Bayfront as generally depicted in Figure 4 below. Conduct further outreach with the Nye Beach community to assess whether or not a scaled down metering concept, focused on core commercial areas as depicted in Figure 5 below, is acceptable or if a non-metering option that consists of fees and/or permit parking is preferable.
- Support metering with permit program for residents, businesses and the fishing community.
- Meter revenues in excess of administrative costs should be dedicated to prioritized parking system investments.
- Evaluate measures on an ongoing basis with attention to economic, land use and related factors that influence parking demand.

#### Wayfinding and Lighting

- Improve branding of city-owned parking lots and facilities and wayfinding between parking areas and destinations.
- Focus wayfinding efforts on under-utilized facilities such as the Hurbert Street lots and Performing Arts Center lot.
- Adjust signage to encourage RV parking and circulation outside of high demand areas along the Bayfront and in Nye Beach.
- Improve street lighting to create a better walking environment and to help activate under-utilized parking in poorly lit areas.

#### Parking Improvements

- Explore opportunities for the City and Port of Newport to partner on a project to add an east gangway access to Port Dock 5 to make Port property more attractive for parking
- Coordinate with the Port on opportunities to more efficiently store and/or rack gear to free up parking on Port property
- Restripe side street parking areas and lots with worn pavement markings (e.g. Canyon Way) to improve efficiently
- A key component is metering public parking in portions of the Bayfront and potentially Nye Beach.

#### Code Revisions

- Add code provisions to allow pervious pavement and other comparable alternatives to paved surfaces for areas suitable for temporary parking
- Allow temporary parking on undeveloped properties during extreme demand periods
- Eliminate minimum off-street parking requirements for new development and redevelopment in metered and permit zones (for most uses)





City of NewportCommunity Development Department169 SW Coast Highway<br/>Newport, OR 97365Phone:1.541.574.0629<br/>Fax:1.541.574.0644

### Figure 4: Bay Front Parking Management Alternative

This map is for informational use only and has not been prepared for, nor is it suitable for legal, engineering, or surveying purposes. It includes data from multiple sources. The City of Newport assumes no responsibility for its compilation or use and users of this information are cautioned to verify all information with the City of Newport Community Development Department.

Image Taken July 2018 4-inch, 4-band Digital Orthophotos Quantum Spatial, Inc. Corvallis, OR

0



Feet

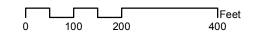
900





City of Newport Community Development Department 169 SW Coast Highway Newport, OR 97365 Phone:1.541.574.0629 Fax:1.541.574.0644 Figure 5: Nye Beach Parking Management (Alternative) Image Taken July 2018 Linch Aband Divided Orthophotos

Image Taken July 2018 4-inch, 4-band Digital Orthophotos Quantum Spatial, Inc. Corvallis, OR This map is for informational use only and has not been prepared for, nor is it suitable for legal, engineering, or surveying purposes. It includes data from multiple sources. The City of Newport assumes no responsibility for its compilation or use and users of this information are cautioned to verify all information with the City of Newport Community Development Department.



Ν 14 Metering, in conjunction with permit and timed parking, is the most significant change recommended by the Parking Management Plan and is proposed as a demand management option at this time because:

- There are not enough parking spaces along the Bay Front and portions of Nye Beach to meet demand.
- Metering with permit parking is an opportunity to improve turnover in high demand areas while enhancing revenues for needed parking improvements.
- Existing revenue is insufficient to address maintenance needs let alone pay for additional supply.
- Resulting condition creates significant congestion and safety issues.
- Timed parking alone, coupled with enforcement will not address the supply problem (observed overstays 5-7%).
- Improvements to wayfinding and lighting, while important, similarly cannot contribute a meaningful number of additional spaces.
- Development opportunities, particularly on the Bayfront, are constrained by the lack of parking.
- Opportunities to add supply or supplement transit services are expensive and require dedicated revenue sources that do not presently exist.

A standing parking advisory committee, with representatives from the three commercial areas should be established to provide oversight. Responsibilities could include:

- Engage policy makers, city committees, staff, and partner organizations to plan for, and facilitate the implementation of parking and other transportation related improvements;
- Provide recommendations regarding city parking policies and programs, including maintenance of parking and related infrastructure, fees, wayfinding, and parking enforcement;
- Advocate and promote public awareness of parking and related initiatives, community engagement, and other efforts to achieve desired policy outcomes.

#### **Capital Projects**

The following is a list of capital projects recommended to enhance the availability or improve the supply of available parking. A transit option was explored to provide users an alternative method of transportation to and from the Bay Front, City Center and Nye Beach. A vanpool/carpool option was also discussed; however, further analysis is needed to determine how the mechanics of such a program would work given the employment dynamics in these areas.

Table 5: Potential Capital Projects

#### Parking System Enhancements (Per study except for refined meter information)

Description	Upfront Cost	Annual Cost (2018)
Implementation of Metered Areas (Bay Front and Nye Beach)	\$634,750	\$42,000
Implementation of Metered Areas (Bay Front Only)	\$435,000	\$28,800
Newport Transit Loop		\$200,000+
Expanded Striping to Un-Marked Spaces (ref: difference between Table 2 and Table 6)	\$10,000	\$5,000
Improved Lighting at 3 <sup>rd</sup> & 6 <sup>th</sup> Street	\$235,000	\$45,000
Gangway from Port parking area to east end of Port Dock 5	\$250,000 - \$750,000	\$7,500
Enhance City-Wide Wayfinding System	\$25,000 - \$125,000	\$5,000
Nye Beach Area Structured Parking	\$2,400,000	\$15,000
Bayfront Structured / On-Pier Parking	\$4,000,000	\$25,000

The Lincoln County adopted a new transit development plan at the same time the Parking Management Plan was being developed. The transit plan includes an enhanced loop between Nye Beach and the Bayfront that utilizes City Hall as a transfer station.

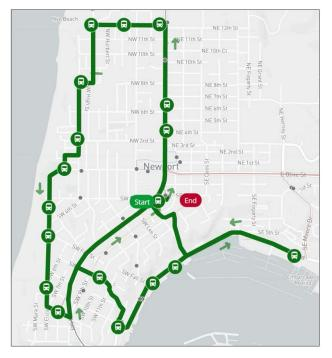
Time: 15-minutes from Nye Beach to City Hall and City Hall to the Bayfront.

Equipment: One new bus

Cost: \$201,000 year

#### Financing

Outlined below are metering and non-metering options for funding parking system improvements. The metering options are limited to the Bayfront and Nye Beach and align with the concept for paid only, paid/permit, and permit/timed concepts Figure 6: Newport Transit Loop



depicted on Figures 4 and 5. A breakdown of the spaces that would be subject to these concepts is listed below in Table 6. Accessible parking spaces in these areas would not be subject to meter limitations.

Table 6: Public Parking in Meter/Permit Concepts

#### Parking Stall Management (By Type)

District	Туре	Paid Only	Paid / Permit	Permit / Timed	Unrestricted
Bay Front	On-Street	144	117	242	72
	Public Lot	0	103	52	23
Nye Beach	On-Street	9	105	268	747
	Public Lot	45	0	21	186

1 Includes unstriped parallel parking spaces in the totals, leading to a larger count than the figures reflected in Table 2.

#### Table 7: Paystation Pricing

#### **Meter Options**

Parking District	# Spaces	# Paystations <sup>1</sup>	Paystation Cost <sup>1</sup>	Signage Cost <sup>2</sup>	Total Cost
Bay Front	364	43	\$344,000	\$91,000	\$435,000
Nye Beach	159	20	\$160,000	\$39,750	\$199,750

1 Roughly one kiosk per eight spaces with adjustments based on lot/street configuration. Price of \$8,000 per kiosk as noted in Study.

2 Signage cost of \$1,250 (sign and post) and assumes one sign per five parking spaces (per the Study). There would likely be cost savings attributed to re-use of existing poles.

#### Table 8: Meter Revenues

Parking District	Meter <sup>1</sup>	Permit (Aggressive) <sup>2</sup>	Permits (Conservative) <sup>3</sup>
Bay Front	\$292,000	\$37,000	\$25,700
Nye Beach	\$134,000	\$28,400	\$19,700

1 Peak demand assumes \$1.00 hour seven days a week from 11am – 5pm, June through September. Meters are weekends only for other months. Assumes same Phase 1 per stall revenue as study.

2 Assumes annual sales at 120% of available spaces in all paid permit and permit timed areas. Priced at \$60.00 per permit. Could be district specific or area wide.

3 Assumes annual sales at 50% of available spaces in all paid permit and permit timed areas. Priced at \$100.00 per permit. Could be district specific or area wide.

Initial installation of meters would need to come from existing city funding sources. Once implemented, anticipated meter revenue is expected to exceed annual expenses and would provide a funding stream to enhance the parking system. The non-meter option (Table 9) relies upon business license and permit parking fees, which could be supplemented with other city funding sources to maintain status quo and low cost enhancements (i.e. striping and wayfinding). For Nye Beach. new revenue could be generated by expanding the boundary of the area where business license surcharges are collected. There is less of an opportunity to do the same in the Bay Front; however, reinstituting contributions from the Port of Newport coupled with increases to existing business license surcharges may generate sufficient funds if paired with a parking permit program.

#### Table 9: Non-Meter Alternative

#### No-Metering Alternative (Timed Parking with Permits)

Bayfront	-	Nye Beach		
Maintenance Needs (Table 4)	\$58,350	Maintenance Needs (Table 4)	\$49,600	
Current Business License Surcharge Revenue <sup>1</sup>	\$13,750	Current Business License Surcharge Revenue	\$6,450	
Maintenance Shortfall	- \$44,600	Maintenance Shortfall	- \$43,150	
New Revenue from Parking Permits <sup>2</sup>	\$25,700	New Revenue from Parking Permits <sup>1</sup>	\$19,700	
New Revenue from Business License Surcharge Fees <sup>3</sup>	\$18,900	New Revenue from Business License Surcharge Fees <sup>2</sup>	\$23,450	

1 This amount would be increased by \$6,000 if the Port of Newport and City of Newport were to execute a new intergovernmental agreement committing the Port to ongoing annual contributions on behalf of the commercial fishing interests.

2 Assumes annual sales at 50% of available spaces in all areas identified as paid, paid permit, or timed permit. Priced at \$100.00 per permit. Could be district specific or area wide.

3 Fees are scalable and the amounts listed reflect what is needed to cover anticipated maintenance costs.

Consideration should be given to phasing fee increases in over time. If other revenue sources become available that can be dedicated to maintenance and/or enhancement of the parking assets then adjustments should be made to the fee structure to ensure equitable contributions from various user groups.

#### GOALS AND POLICIES PUBLIC FACILITIES ELEMENT

#### **PUBLIC PARKING**

<u>Goal 1</u>: Maximize the available parking supply in Nye Beach, Bay Front, and City Center areas to support a vibrant working waterfront and retail-oriented, tourist commercial businesses, and mixed-use neighborhoods.

Policy 1.1: Promote the use of under-utilized public parking areas.

Implementation Measure 1.1.1: Improve branding of City-owned parking lots and facilities and wayfinding between parking areas and destinations.

<u>Implementation Measure 1.1.2</u>: Add street lighting to create a better walking environment and to help activate parking in poorly lit areas.

Implementation Measure 1.1.3: Adjust signage to encourage RV parking in the Hurbert Street lot and along Elizabeth Street.

Implementation Measure 1.1.4: Identify specific measures that can be taken to enhance visibility and increase the use of the Hurbert Street lots and Performing Arts Center lot.

<u>Policy 1.2</u>: Promote alternative modes of transportation to reduce vehicle trips to and from Nye Beach and the Bayfront.

<u>Implementation Measure 1.2.1:</u> Support efforts to establish a rapid transit loop between the Bayfront, City Center, and Nye Beach as outlined in the Lincoln County Transit Development Plan (April 2018).

<u>Implementation Measure 1.2.2:</u> Coordinate with area employers on opportunities to expand carpool or vanpool options.

<u>Implementation Measure 1.2.3</u>: Continue to expand the bicycle and pedestrian network to improve connectivity and user options.

<u>Policy 1.3</u>: Consider demand management strategies to improve parking turnover for public parking areas where occupancies are "functionally full" (i.e. at or near 85% percent during peak periods).

<u>Implementation Measure 1.3.1</u>: Pursue metered zones, hybrid paid / permit, and hybrid permit / timed zones for high demand areas along the Bayfront.

<u>Implementation Measure 1.3.2:</u> Support metering with a permit program for residents, businesses, and the fishing community.

Implementation Measure 1.3.3: Conduct outreach with the Nye Beach community to assess whether or not a scaled down metering concept, focused

on core commercial areas is acceptable or if a non-metering option that consists of fees, permit parking, or other dedicated funding sources is preferable.

<u>Policy 1.4</u>: Investigate opportunities to enhance the supply of public and privately owned parking through strategic partnerships in a manner that best leverages limited funding.

#### <u>Goal 2</u>: Maintain public parking assets so that they are suitable to meet the needs of all users.

<u>Policy 2.1</u>: Develop financing strategies that secure equitable contributions from parties that benefit from and utilize public parking.

Implementation Measure 2.1.1: Metering should be directed to peak demand periods, as opposed to year round, with a baseline for pricing that is consistent with the recommendations contained in the Newport Parking Management Plan (March 2018).

Implementation Measure 2.1.2: In areas where metering is not implemented, fees from businesses and users should be adjusted to cover anticipated maintenance costs, unless other revenue sources are identified for that purpose.

<u>Implementation Measure 2.1.3:</u> Revenues generated from public parking meters, permits or other fees should be dedicated to public parking, and not used to support other city programs.

<u>Implementation Measure 2.1.4</u>: Business license surcharge fees now imposed in the Bayfront, Nye Beach, and City Center should be expanded to apply to short-term rentals, but otherwise maintained in their present form until other funding sources are established.

Policy 2.2: Establish a program for routine maintenance of public parking lots.

<u>Implementation Measure 2.2.1:</u> Incorporate scheduled resurfacing, striping, and reconstruction of the public parking lots into the City's Capital Improvement Plan.

<u>Policy 2.3</u>: Consider adjustments to funding maintenance of public parking areas in City Center once the urban renewal funded transportation system planning effort for that area is complete.

<u>Policy 2.4:</u> Evaluate parking management practices at the City Hall Campus to ensure available parking is sufficient to meet anticipated needs.

<u>Goal 3</u>: Implement changes to how the City manages public parking in a manner that is easily understood by the public, meets the needs of area businesses, recognizes seasonality of certain uses, and is effectively enforced.

<u>Policy 3.1</u>: Ensure city codes and policies provide a clear administrative framework for implementing metering, permitting, or other regulatory tasks.

<u>Policy 3.2</u>: Identify opportunities to facilitate economic development in areas where parking is limited.

<u>Implementation Measure 3.2.1:</u> Add code provisions to allow pervious pavement and other comparable alternatives to paved surfaces for areas suitable for temporary parking.

<u>Implementation Measure 3.2.2:</u> Allow temporary parking on undeveloped properties during extreme demand periods.

<u>Implementation Measure 3.2.3:</u> Reduce or eliminate minimum off-street parking requirements for new development or redevelopment in metered and meter/permit zones.

<u>Policy 3.3</u>: Scale code enforcement resources commensurate to the demands of the parking program.

## Goal 4: Provide opportunities for the public to inform city decision making related to the management of public parking areas.

<u>Policy 4.1</u>: Provide a structured method for members of the public to advise policymakers and staff on how the city might best leverage and invest in its parking and transportation-related assets.

<u>Implementation Measure 4.1.1</u>: Establish a standing parking advisory committee, with representation from affected areas.

<u>Implementation Measure 4.1.2:</u> Utilize public processes to evaluate parking measures on an ongoing basis with attention to economic, land use and related factors that influence parking demand.

#### **CITY OF NEWPORT**

#### ORDINANCE NO.

#### AN ORDINANCE AMENDING CHAPTER TWO OF THE NEWPORT MUNICIPAL CODE BY ADDING SECTION 2.05.085 ESTABLISHING A PARKING ADVISORY COMMITTEE

WHEREAS, the city has established special parking areas in its Bayfront, Nye Beach, and City Center commercial districts; and

WHEREAS, businesses and residents within these parking areas rely upon public parking to meet their needs; and

WHEREAS, city recognizes that public parking assets in these areas must be maintained, enhanced, and supplemented in order for the districts to remain vibrant; and

WHEREAS, the city wishes to provide opportunities for individuals or entities that own property or businesses within special parking areas to advise policy makers and staff on how the city might best leverage and invest in its parking and transportation-related assets; and

WHEREAS, the Mayor and City Council find that establishing a standing committee with a liaison to city staff is a means of fulfilling those goals.

#### THE CITY OF NEWPORT ORDAINS AS FOLLOWS:

The Newport Municipal Code is hereby amended by the addition of Section 2.05.085 establishing the Parking Advisory Committee, to read as follows:

#### 2.05.085 Parking Advisory Committee

- A. <u>Parking Advisory Committee Established</u>. There is hereby established a Parking Advisory Committee. The Committee shall consist of <u>nine\_seven (97)</u> members. Members shall be appointed by the Mayor and confirmed by the City Council. To be eligible for appointment, members shall reside, own property, own a business, or work within a special parking area as defined in Section 14.14.100. The Parking Advisory Committee membership shall be comprised of include:
  - 1. Three Two members each from the Bayfront, Nye Beach, and City Center special parking areas; and
  - 2. At least one of the representatives from the Bayfront shall be affiliated with the commercial fishing industry or Port of Newport; and
  - 3. At least one of the representatives from Nye Beach shall reside within the boundaries of the special parking area; and.
  - 4. At least one of the representatives from City Center shall be affiliated with an institutional user, such as Lincoln County, Samaritan Pacific Hospital or the School District.

- B. <u>Term of Office</u>. Appointments will be made for a term of three years or until successors are appointed. Initial appointments will serve staggered terms. Terms of office shall begin the first day of the calendar year. Any vacancy shall be filled for the remainder of the unexpired term in the same manner provided in A. above.
- C. <u>Committee Leadership and Meetings</u>. A Chair and Vice-Chair shall be elected by the Committee members at the first meeting of each calendar year. The Committee will hold quarterly meetings with additional special meetings as needed.
- D. <u>General Powers and Duties</u>. The Parking Advisory Committee shall have the following powers, duties, and functions as it relates to special parking areas:
  - 1. Engage policy makers, city committees, staff, and partner organizations to plan for, and facilitate the implementation of parking and other transportation related improvements;
  - Provide recommendations regarding city parking policies and programs, including maintenance of parking and related infrastructure, fees, wayfinding, <u>transit</u>, <u>sidewalk connectivity</u>, and parking enforcement;
  - 3. Advocate and promote public awareness of parking and related initiatives, community engagement, and other efforts to achieve desired policy outcomes.
- E. <u>Administrative Support</u>. The Community Development Department shall perform administrative functions for the Parking Advisory Committee.

Effective Date. This ordinance shall become effective July 1, 2019.

Adopted by the Newport City	Council on	, 2019
Signed by the Mayor on		, 2019.

Dean Sawyer, Mayor

ATTEST:

Peggy Hawker, City Recorder

APPROVED AS TO FORM:

Steven E. Rich, City Attorney

#### CITY OF NEWPORT RESOLUTION NO. \_\_\_\_\_

#### RESOLUTION SETTING PARKING DISTRICT BUSINESS LICENSE FEES

WHEREAS, at the request of area business owners, the Newport City Council adopted Ordinance Nos. 1993, 2009, and 2020 establishing the Nye Beach, City Center and Bayfront Commercial Parking Districts ("Parking Districts") to generate funding to pay for parking system improvements in the respective commercial areas; and

WHEREAS, each of the Parking Districts is an economic improvement district pursuant to ORS Chapter 223, funded through a business license surcharge and authorized for an initial five year period; and

WHEREAS, the effective period of these economic improvement districts was extended with Ordinance Nos 1993, 2078, 2098, and 2134, with the districts now set to expire June 30, 2019; and

WHEREAS, the latest round of extensions were undertaken to provide an opportunity for a parking study to be performed to establish whether or not the Parking Districts should continue in their current form or whether an alternative approach should be pursued to address each of the areas parking needs; and

WHEREAS, while the parking study is complete, and has been vetted and revised with the assistance of a citizen advisory committee, recommendations on how best to address parking needs, including parking management and funding strategies, have not yet been finalized; and

WHEREAS, it is in the public interest that business license surcharges imposed within the Parking Districts remain in effect until parking management and funding strategies are finalized in order to provide a seamless transition; and

WHEREAS, this can most effectively be accomplished by allowing the economic improvement districts to expire and instead impose business license surcharges under Section 4 of the City Charter and the City's Constitutional Home Rule authority, as implemented through Chapter 4.05 of the Newport Municipal Code; and

WHEREAS, NMC 4.05.030(C) establishes that business license annual fees shall be determined by City Council resolution and the fees set forth herein serve as a portion of the business license annual fee for businesses operating within the Parking Districts.

#### THE CITY OF NEWPORT RESOLVES AS FOLLOWS:

<u>Section 1. Parking Districts Established.</u> The boundary of the Parking Districts shall be as established with Ordinance No. 1993, 2009, and 2020, as amended, as graphically depicted on Exhibit A.

<u>Section 2.</u> Parking District business license annual fee. The business license annual fee, framed as a business license surcharge in the fee schedule, shall be as follows:

<ul> <li>A. Nye Beach Parking District.</li> <li>Business provides no off-street parking spaces:</li> <li>Business provides 1-3 off-street parking spaces:</li> <li>All other businesses:</li> </ul>	\$250.00 \$150.00 \$100.00
B. City Center Parking District.	\$35.00
C. Bay Front Parking District. Fewer than 5 employees: 5 to 20 employees: More than 20 employees:	\$150.00 \$300.00 \$600.00

<u>Section 3.</u> Relationship to other Business License Fees. Fees set forth in Section 2, are in addition to other business license fees collected pursuant to NMC Chapter 4.05.

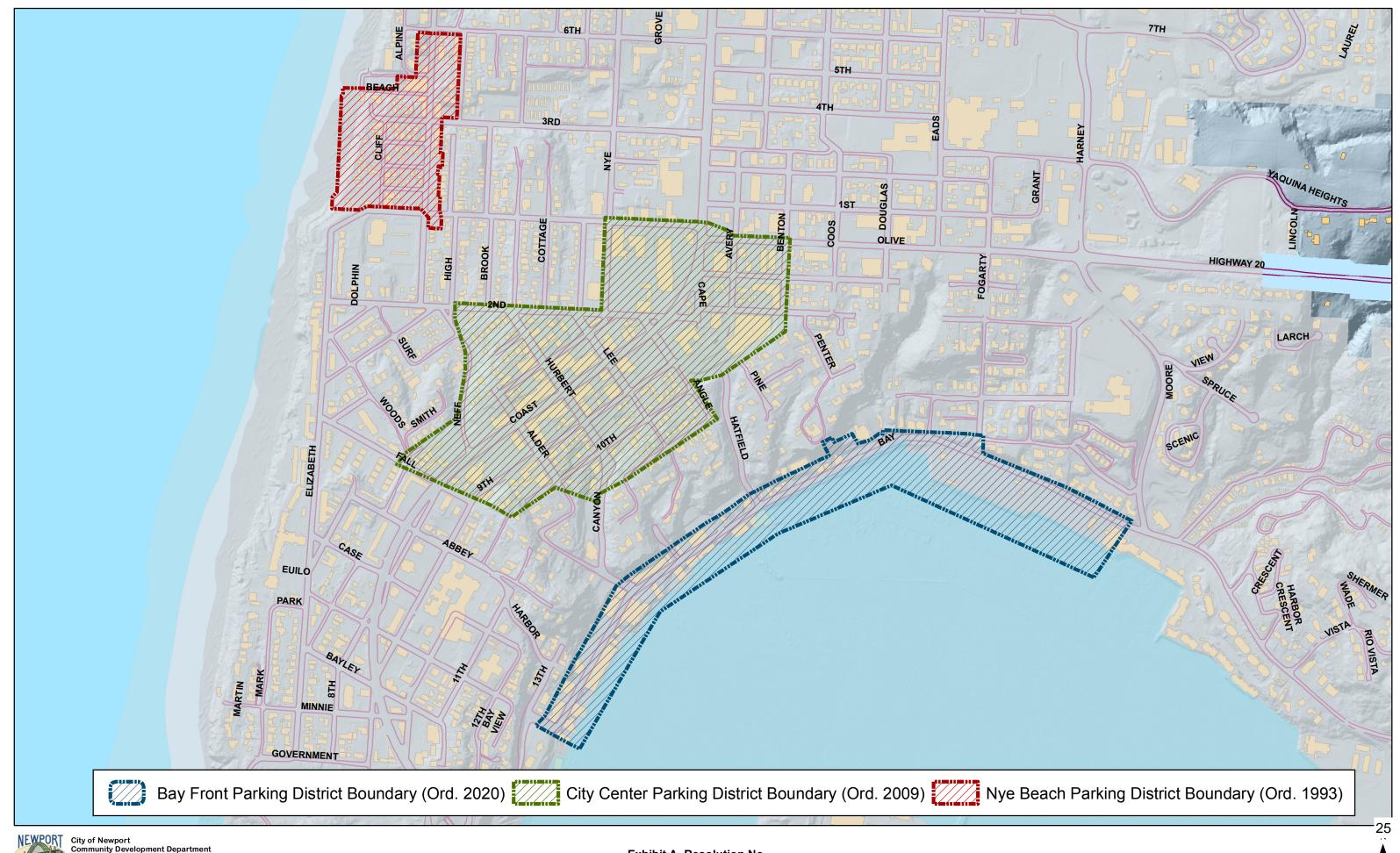
<u>Section 4.</u> Special Parking Area Requirements. NMC 14.14.100 provides that off-street parking within a Parking District shall be provided as specified by the Parking District. For that purpose, the business license annual fee established herein shall exempt new development or redevelopment from having to provide up to five (5) off-street parking spaces, just as it did when the economic improvement districts were effective. Businesses that require more than five (5) off-street parking spaces shall provide the additional spaces in accordance with applicable provisions of the Newport Zoning Ordinance (NMC Chapter 14).

<u>Section 5. Effective Date.</u> This resolution is effective immediately upon adoption.

Adopted by the Newport City Council on June 17, 2019

Dean H. Sawyer, Mayor

ATTEST:



ORECON This map is for informational use only and has not been prepared for, nor is it suitable for legal, engineering, or surveying includes data from multiple sources. The City of Newport assumes no responsibility for its compliation or use and users o information are causioned to verify all information with the City of Newport Community. Development Developm

Phone:1.541.574.0629 Fax:1.541.574.0644

169 SW Coast Highway Newport, OR 97365

Fee 1,200

Date: 5/31/19

A

#### **Derrick Tokos**

From:	cris torp <cristorp1@hotmail.com></cristorp1@hotmail.com>
Sent:	Tuesday, April 30, 2019 7:40 AM
То:	Derrick Tokos; 'Janet Webster'
Cc:	Laura Anderson; Gary Ripka; sharon@actionnet.net; Linda Niegebauer; Wendy Engler; Jody George; Bill Bain; Frank Geltner; Tom McNamara; Bill Branigan; jlackey@portofnewport.com; abretz@portofnewport.com; cbruce@co.lincoln.or.us; jkay@co.lincoln.or.us; Jason Malloy; oregone@live.com; Sherri Marineau; CM Hall; Ryan Parker
Subject:	Re: Agenda and Materials for Tuesday's Parking Study Advisory Committee Meeting

Derrick,

Again, let me apologize for my lack of planning which prevents me from attending today's meeting.

About today's agenda: There were some specific suggestions from the council's work session (4/15/19) to which no reference is made on the agenda. In addition to some "process" and "timeline" items I recall that the council seemed to ask for more assurances about incentivizing various parking alternatives and equality/fairness issues. As a group the PSAC has had some discussions about various "incentive" ideas, but none of those has seemed to have taken root. [A number of the larger businesses on the Bayfront have instituted incentive programs for their employees: some have their employees "agree" to not park on Bay Boulevard; other employers wonder "where their employees are supposed to park"; others provide employee shuttles.] More group discussion may need to take place to flesh-out any potential City involvement. The PSAC has not (to this point, I believe) discussed "equality": Since it now appears that the Bayfront may be the sole beneficiary of 'metered parking' is that fair and equitable? Does this option constitute a major <u>dis</u>advantage for businesses, employers/employees and visitors to the Bayfront?

cris

From: Derrick Tokos <D.Tokos@NewportOregon.gov> Sent: Monday, April 29, 2019 5:13 PM

To: 'Janet Webster'

**Cc:** cris torp; Laura Anderson; Gary Ripka; sharon@actionnet.net; Linda Niegebauer; Wendy Engler; Jody George; Bill Bain; Frank Geltner; Tom McNamara; Bill Branigan; jlackey@portofnewport.com; abretz@portofnewport.com; cbruce@co.lincoln.or.us; jkay@co.lincoln.or.us; Jason Malloy; oregone@live.com; Sherri Marineau; CM Hall; Ryan Parker **Subject:** RE: Agenda and Materials for Tuesday's Parking Study Advisory Committee Meeting